## DEPARTMENT OF CITY PLANNING

### **RECOMMENDATION REPORT**

City Pl	anning C	Commission	Case No.:	CPC-2015-779-GPA-ZC-DE SPR
Date:	October 1	13, 2016	CEQA No.:	ENV-2015-780-MND
Time:	After 8:30	) a.m.	Council No.	CD 8 – Harris-Dawson
Place:	City Hall		Plan Area:	West Adams-Baldwin Hills-
	Public Wo	orks Board Room		Leimert
	200 N. Sp	pring Street, Room 350	Specific Plan:	South Los Angeles Alcohol
		les, CA 90012		Sales
			Certified NC:	Empowerment Congress
Public H	earing:	Held June 29, 2016		West
Appeal S	tatus:	Zone Change appealable to City	GPLU:	Low Medium II Residential
••		Council by applicant if disapproved in	Zone:	RD2-1
		whole or in part by the CPC. Site		
		Plan Review appealable to City	Applicant:	Abraham Shofet
		Council.	••	JMDB Holdings
Expiratio	n Date:	October 13, 2016		en 2 2 Horan ge
			Representative:	Armen Ross
				The Ross Group

#### PROJECT LOCATION:

3831 W. Stocker Street

**PROPOSED PROJECT:** The proposed project includes demolition of a vacant 18,157-square foot two-story medical office building to construct a four-story apartment building with 74 multi-family residential units. The building is proposed for 45 feet in height, with three stories of residential units, and two levels of parking (one ground floor and one subterranean level) providing 120 spaces. The project provides 12,000 square feet of open space, including a recreation deck and community room. The applicant has requested a 35 percent by-right density bonus, to allow 74 units, or an increase of 19 units over the base density of 55 units permitted. In exchange for the density bonus, the applicant will set aside 7 of the total units for Very Low Income households for a period of 55 years.

The property is located in the West Adams-Baldwin Hills-Leimert Community Plan at the northwest corner of Stocker Street and Don Felipe Drive, adjacent to unincorporated Los Angeles County. The project vehicular access will be from Don Felipe Drive, with no vehicular access from Stocker Street.

REQUESTED ACTION:

- Pursuant to Section 21082.1(c)(3) of the California Public Resources Code, Adopt the Mitigated Negative Declaration ENV-2015-780-MND and the Mitigation Monitoring Program for the above referenced project.
  - 2. Pursuant to LAMC Section 12.32 of the Municipal Code, a **Zone Change** from the existing RD2-1 zone to (T)(Q)RD1.5-1 zone.
  - 3. Pursuant to Section 16.05 of the Municipal Code, **Site Plan Review** for a project which results in an increase of 50 or more residential units.

#### **RECOMMENDED ACTIONS:**

- 1. Approve and Recommend the City Council Adopt the Mitigated Negative Declaration ENV-2015-780-MND and Mitigation Monitoring Program for the above referenced project.
- 2. **Approve and Recommend** the City Council **Adopt** a **Zone Change** <u>from</u> the existing RD2-1zone <u>to</u> (T)(Q)RD1.5-1 zone, subject to the Conditions of Approval.
- 3. Approve the Site Plan Review findings.

VINCENT P. BERTONI, AICP Director of Planning

Faisal Roble, Principal City Planner

Debbie Lawrence, AICP, Senior City Planner

# TABLE OF CONTENTS

Project	t AnalysisA-1
Proj	iect Summary iect Background iclusion
(Q) Qua	alified Conditions of ApprovalQ-1
(T) Con	nditions of Approval
Conditi	ions of ApprovalC-1
Finding	gsF-1
Entit	ieral Plan Findings tlement Findings QA Findings
Public	Hearing and CommunicationsP-1
Exhibit	S:
A - F	Plans
F S F	Site Plan Floor Plans Sections and Elevations Renderings Landscape Plan
B – I	Maps
E	81 – Vicinity Map 82 – Radius Map 83 – General Plan Land Use Map 84 – Zoning Map

C – Environmental Clearance - ENV-2015-780-MND and Mitigation Monitoring Program

### **PROJECT ANALYSIS**

#### **Project Summary**

The project site is located in the West Adams-Baldwin Hills-Leimert Community Plan at the northwest corner of Stocker Street and Don Felipe Drive. This report contains discussion, recommendations, conditions and findings for the demolition of an existing 18,157-square foot medical office building to construct a four-story apartment building with 74 multi-family residential units. The building is proposed for 45 feet in height, with three stories of residential units and two levels of parking. The project provides 12,000 square feet of total open space, including a recreation deck and community room. The applicant has requested a 35 percent by-right density bonus to allow 74 units, or an increase of 19 units over the base density of 55 units permitted. In exchange, the applicant will set aside 7 units (11 percent of the base units) for Very Low Income households for a period of 55 years. The applicant originally proposed a 56-foot tall building with 127 units, and would have required a General Plan Amendment to change the land use designation to Medium Residential, along with a zone change to R3-1 and an off-menu density bonus entitlement to achieve this density and additional height. Because the site is located in a High Fire Severity Zone, the project was not eligible to utilize on-menu incentives pursuant to LAMC 12.22. A.25.

#### Zoning, Height and FAR

The site is currently zoned RD2-1 with a land use designation of Low Medium II Residential. The applicant has requested a Zone Change to RD1.5-1, which is consistent with the Low Medium II Residential land use designation. Based on the gross lot area of 82,933 square feet, the existing zoning of RD2-1 would allow 41 units, while the proposed zoning of RD1.5-1 would allow 55 units. Height District 1 allows a maximum height of 45 feet and a Floor Area Ratio (FAR) of 3:1.

#### Parking

A total of 120 parking spaces are provided in one (1) subterranean level and one ground level, as well as 74 long-term and 13 short-term bicycle spaces.

#### Site Design

The project design utilizes the slope at the rear and the sides of the site so that the height does not obstruct views of the Los Angeles skyline for residents above the site. The site design complements the Medium Density residential neighborhoods in the immediate area as well as the character of the nearby commercial areas along Stocker Street and Crenshaw Boulevard. The building incorporates a primary entrance along Don Felipe Drive, with pedestrian access to the residential lobby. Vehicular access is provided via Don Felipe Drive.

#### **Project Background**

#### Existing Uses

The existing buildings on the site are proposed for demolition, including a vacant 18,157-square foot, 2-story tall medical office building, a small accessory structure, and surface parking lot.

#### Surrounding Zones and Uses

Property surrounding the site is zoned RD2-1, C2-1, RD1.5-1, and [Q]RD1.5-1-H. In 1989, Ordinance No. 164,472 established a height limit of 30 feet, along with several open space conditions, for the site zoned [Q]RD1.5-1-H. Uses include medical offices, multi-family development, churches and the historic Sanchez Adobe, or Sanchez Ranch. Located on Don Felipe Drive, parts of this adobe structure were built as early as 1791, and have designation as a Los Angeles Historic Cultural Monument (No. LA-487).). The project site is bordered on the south by Stocker Street, and to the south of Stocker, by unincorporated Los Angeles County. The site

is located less than ½ mile from Crenshaw Boulevard and Martin Luther King Boulevard, which are surrounded by General Commercial, Community Commercial and Regional Commercial land use designations.

#### Streets and Circulation

Stocker Street, is a designated Major Highway Class II, with a halfway right-of-way width of 50 feet. A 2 foot dedication is being requested from the Bureau of Engineering to complete the 52-foot halfway right-of-way width. There will be no vehicular access to or from Stocker Street.

Don Felipe Drive is a Collector Street with a halfway right-of-way width of 30 feet. The project is providing a 3-foot wide dedication to complete the 33-foot halfway right-of-way width, in accordance with Collector Street standards under Mobility Plan 2035.

Don Tomaso Drive is a Local street. The project is providing a 9-foot wide strip of land along the property frontage to complete a 30-foot half right-of-way in accordance with Local Street standards.

#### Citywide Urban Design Guidelines and the Professional Volunteer Program

The project has been evaluated against the Citywide Urban Design guidelines and is found to be in substantial conformance with them. The building façade incorporates a modern design that is articulated with different materials, colors, textures, vertical columns, and balconies. The façades of the building have architectural treatments to ensure there are no blank or unarticulated walls. The proposed project was reviewed by the Department of City Planning's Urban Design Studio - Professional Volunteer Program (PVP) on January 19, 2016. Present at the meeting were staff of the Urban Design Studio, Plan Implementation planners, and volunteer architects. The project was introduced by the Urban Design Studio and discussion followed relative to the general layout, design and massing, façade, open space, landscaping and pedestrian connections. Comments in general were positive, but the PVP architects had some concerns about pedestrian connections with the neighborhood and the buildings mass.

The PVP recommended that the primary building entrance be located at the corner for better connection to neighboring amenities, and that the building entrance be designed as a grand focal feature. The entrance is located along Don Felipe Drive and creates a focal feature through varying architectural elements and colors that are differentiated from the façade of the building. They also recommended that common area amenities be oriented towards the street with a high degree of transparency to maximize visual connection from the street to the building interior. Other suggestions were that open space and courtyards be oriented to the east for optimal views to the city and skyline, and that rooftop amenities be provided to take advantage of the views and create sufficient natural lighting for residences. The participants also recommended that any undeveloped portions of the hillside retain landscaping.

### Conclusion

The Department recommends the project as conditioned. The zone change is appropriate in that it will provide affordable housing for the community in a development that complements the character of the Medium Density residential neighborhood. The building respects the hillside topography of the area by keeping the roofline below the ridgeline of Don Tomaso Drive. The applicant originally proposed a 56-foot tall building with 127 units, and would have required a General Plan Amendment along with a zone change to R3-1 as well as an off-menu density bonus entitlement to achieve this density and additional height. However, based on community input, the applicant revised the project, reducing it to 74 units in a 45-foot tall building.

### (Q) QUALIFIED CONDITIONS OF APPROVAL

Pursuant to Section 12.32 G of the Municipal Code, the following limitations are hereby imposed upon the use of the subject property, subject to the "Q" Qualified classification.

#### A. Entitlement Conditions

- 1. **Site Plan.** The use and development of the property shall be in substantial conformance with the Plot plan and elevations submitted with the application and marked **Exhibit A**, and attached to the administrative file. Prior to the issuance of building permits, revised, detailed development plans that show compliance with all conditions of approval, including complete landscape and irrigation plans, shall be submitted to the City Planning Department for review.
- 2. **Use**. Use of the subject property shall be limited to the use and area provisions of the RD1.5 zone, as defined in Section 12.09 of the Los Angeles Municipal Code (LAMC).
- 3. **Height**. The majority of the building shall be limited to a height of 45 feet, as defined by Los Angeles Municipal Code (LAMC) Section 12.03 and allowed per LAMC Section 12.21.1. Any structures on the roof, such as air condition units and other equipment, shall be fully screened from view of any abutting properties.
- 4. Residential Density. The project shall be limited to not more than 74 dwelling units.
- 5. Affordable Units. A minimum of seven (7) units, that is 11 percent of the base 55 dwelling units, shall be reserved as affordable units, as defined by the State Density Bonus Law 65915 (C)(2).
- 6. **Change in Restricted Units**. Deviations that increase the number of restricted affordable units or that change the composition of units shall be consistent with LAMC Section 12.22 A.25.
- 7. Housing Requirements. Prior to issuance of a building permit, the owner shall execute a covenant to the satisfaction of the Los Angeles Housing and Community Investment Department (HCIDLA) to make (7) units available to Very-Low Income Households, for sale or rental as determined to be affordable to such households by HCIDLA for a period of 55 years. Enforcement of the terms of said covenant shall be the responsibility of HCIDLA. The applicant will present a copy of the recorded covenant to the Department of City Planning for inclusion in this file. The project shall comply with the Guidelines for the Affordable Housing Incentives Program adopted by the City Planning Commission and with any monitoring requirements established by the HCIDLA. Refer to the Density Bonus Legislation Background section of this determination.
- 8. **Parking.** The project shall provide parking pursuant to LAMC Section 12.21.A4. However, notwithstanding Section 12.21 A.4 of the LAMC, the project shall be permitted to have a maximum 120 on-site parking spaces.
- 9. Loading. A loading space shall be provided in accordance with Section 12.21 C.6. The loading area shall be secured by gates, fencing, or other appropriate security measure and it shall be maintained free of any trash or debris for the life of the project.
- 10. **Refuse/recycling area.** Details shall be provided on the method of enclosure for the refuse/recycling areas at the time of final plan sign off. The refuse/recycling area shall be

secured with an enclosure that fully screens the view of the refuse/recycling area. It shall be constructed in a style similar to that of the main building.

#### **B. Environmental Conditions**

#### 11. Tree Removal (Non-Protected Trees).

- Prior to the issuance of any permit, a plot plan shall be prepared indicating the location, size, type, and general condition of all existing trees on the site and within the adjacent public right(s)-of-way.
- All significant (8-inch or greater trunk diameter, or cumulative trunk diameter if multitrunked, as measured 54 inches above the ground) non-protected trees on the site proposed for removal shall be replaced at a 1:1 ratio with a minimum 24-inch box tree. Net, new trees, located within the parkway of the adjacent public right(s)-of-way, may be counted toward replacement tree requirements.
- Removal or planting of any tree in the public right-of-way requires approval of the Board of Public Works. Contact Urban Forestry Division at: 213-847-3077. All trees in the public right-of-way shall be provided per the current standards of the Urban Forestry Division the Department of Public Works, Bureau of Street Services.

### 12. Transportation (Haul Route).

The developer shall install appropriate traffic signs around the site to ensure pedestrian and vehicle safety.

- The applicant shall be limited to no more than two trucks at any given time within the site's staging area.
- There shall be no staging of hauling trucks on any streets adjacent to the project, unless specifically approved as a condition of an approved haul route.
- No hauling shall be done before 9 a.m. or after 3 p.m.
- Trucks shall be spaced so as to discourage a convoy effect.
- On substandard hillside streets, only one hauling truck shall be allowed on the street at any time.
- A minimum of two flag persons are required. One flag person is required at the entrance to the project site and one flag person at the next intersection along the haul route.
- Truck crossing signs are required within 300 feet of the exit of the project site in each direction.
- The owner or contractor shall keep the construction area sufficiently dampened to control dust caused by grading and hauling, and at all times shall provide reasonable control of dust caused by wind.
- Loads shall be secured by trimming and watering or may be covered to prevent the spilling or blowing of the earth material.
- Trucks and loads are to be cleaned at the export site to prevent blowing dirt and spilling of loose earth.
- No person shall perform grading within areas designated "hillside" unless a copy of the permit is in the possession of a responsible person and available at the site for display upon request.
- A log documenting the dates of hauling and the number of trips (i.e. trucks) per day shall be available on the job site at all times.

### 13. Safety Hazards

The developer shall install appropriate traffic signs around the site to ensure pedestrian, bicycles, and vehicle safety. The applicant shall submit a parking and driveway plan that

incorporates design features that reduce accidents, to the Bureau of Engineering and the Department of Transportation for approval.

#### 14. Inadequate Emergency Access.

The applicant shall submit a parking and driveway plan to the Bureau of Engineering and the Department of Transportation for approval that provides code-required emergency access.

### 15. Inadequate Emergency Access (Hillside Streets – Construction Activities)

- No parking shall be permitted on the street during Red Flag Days in compliance with the "Los Angeles Fire Department Red Flag No Parking" program.
- All demolition and construction materials shall be stored on-site and not within the public right- right-of-way during demolition, hauling, and construction operations.

### CONDITIONS FOR EFFECTUATING (T) TENTATIVE CLASSIFICATION REMOVAL

Pursuant to Section 12.32 G of the Municipal Code, the (T) or [T] Tentative Classification shall be removed by the recordation of a final parcel or tract map or by posting of guarantees through the B-permit process of the City Engineer to secure the following without expense to the City of Los Angeles, with copies of any approval or guarantees provided to the Department of City Planning for attachment to the subject planning case file.

Dedication(s) and Improvement(s): Prior to the issuance of any building permits, except demolition, excavation, or foundation permits, public improvements and dedications for streets and other rights of way adjoining the subject property shall be guaranteed to the satisfaction of the Department of Public Works, Bureau of Engineering, Fire Department (and other responsible City, regional, and Federal government agencies, as may be necessary).

The improvements shall include the following:

#### 1. Dedication Required:

**Stocker Street** (Boulevard II) – A 10-foot wide strip of land along the property frontage to complete a 55-foot half right-of-way in accordance with Boulevard II Street standards in accordance to Mobility Plan 2035, including a 20-foot radius property line return at the intersection with Don Felipe Drive.

**Don Felipe Drive** (Collector Street) – A 3-foot wide strip of land along the property frontage to complete a 33-foot half right-of-way in accordance with Collector Street standards in accordance to Mobility Plan 2035.

**Don Tomaso Drive** (Local Street) – A 9-foot wide future street along the property frontage to complete a 30-foot half right-of-way in accordance with Local Street standards.

#### 2. Improvements Required:

**Stocker Street** – Construct additional sidewalk in the dedicated area to complete a minimum 15-foot wide concrete sidewalk. Repair all broken, off-grade or bad order concrete curb, 2-foot gutter and existing sidewalk. Upgrade all driveways to comply with ADA requirements and close all unused driveways with standard curb height, 2-foot gutter and sidewalk.

**Don Felipe Drive** – Construct additional concrete sidewalk in the dedicated area. Repair all broken, off-grade and bad order concrete curb, gutter and existing sidewalk. Upgrade all driveways to comply with ADA requirements and close all unused driveways.

**Don Tomaso Drive** – The applicant should make a request to the Department of Transportation for the feasibility of installing a crosswalk in this area. Bureau of Engineering has no objection to this proposal.

Install tree wells with root barriers and plant street trees satisfactory to the City Engineer and the Urban Forestry Division of the Bureau of Street Services. The applicant should contact the Urban Forestry Division for further information (213) 847-3077.

Notes: Street lighting may be required satisfactory to the Bureau of Street Lighting (213) 847-1551. Department of Transportation may have additional requirements for dedication and improvements.

Refer to the Department of Transportation regarding traffic signs (213) 482-7024.

Refer to the Fire Department regarding fire hydrants (213) 482-6543.

- 3. Roof drainage and surface run-off from the project shall be collected and treated at the site and directed to the streets via drain system constructed under the sidewalk and through the curb drains connected to the catch basins.
- 4. Sewer lines exist in Don Felipe Drive. Extension of the 6-inch house connection laterals to the new property line may be required. All Sewerage Facilities Charges and Bonded Sewer Fees are to be paid prior to obtaining a building permit.
- 5. An investigation by the Bureau of Engineering Central District Office Sewer Counter may be necessary to determine the capacity of the existing pubic sewers to accommodate the proposed development. Submit a request to the Central District Office of the Bureau of Engineering at (213) 482-7050.
- 6. Submit shoring and lateral support plans to the Bureau of Engineering Excavation Counter for review and approval prior to excavating adjacent to the public right-of-way (213) 482-7048.
- 7. Submit parking area and driveway plan to the Central District Office of the Bureau of Engineering and the Department of Transportation for review and approval.
- 8. Make the necessary arrangements with the Los Angeles County Department of Public Works for any necessary permits with respect to any construction and drainage discharge within or adjacent to Stocker Street.
- 9. Obtain a revocable permit from the Central District Office of the Bureau of Engineering for any structures, wall, fence and landscaping to remain in the dedicated right-of-way (213) 482-7055.

### **CONDITIONS OF APPROVAL**

#### Administrative Conditions of Approval

- 1. **Approval, Verification and Submittals.** Copies of any approvals, guarantees or verification of consultations, review or approval, plans etc., as may be required by the subject conditions, shall be provided to the Department of City Planning for placement in the subject file.
- 2. **Code Compliance.** Use, area, height, and yard regulations of the zone classification of the subject property shall be complied with, except where granted conditions differ herein.
- 3. **Compliance.** Compliance with these conditions and the intent of these conditions shall be to the satisfaction of the Department of City Planning and any designated agency or the agency's successor and in accordance with any stated laws or regulations, or any amendments thereto.
- 4. **Building Plans.** All the Conditions of Approval, and any other written modifications, shall be printed on the final building plans / drawings submitted to the Department of City Planning and the Department of Building and Safety.
- 5. **Corrective Conditions.** The authorized use shall be conducted at all times with due regard for the character of the surrounding district, and the right is reserved to the City Planning Commission, or the Director pursuant to Section 12.27.1 of the Municipal Code, to impose additional corrective conditions if, in the Commission's or Director's opinion, such conditions are proven necessary for the protection of persons in the neighborhood or occupants of adjacent property.
- 6. **Final Plans.** Prior to the issuance of any building permits for the project by the Department of Building and Safety, the applicant shall submit all final construction plans that are awaiting issuance of a building permit by the Department of Building and Safety for final review and approval by the Department of City Planning. All plans that are awaiting issuance of a building permit by the Department of Building and Safety shall be stamped by Department of City Planning staff "Final Plans". A copy of the Final Plans, supplied by the applicant, shall be retained in the subject case file.
- 7. **Department of Building and Safety.** The granting of this Determination by the Director of Planning does not in any way indicate compliance with applicable provisions of the Los Angeles Municipal Code (LAMC). Any corrections and/or modifications to plans made subsequent to this determination by a Department of Building and Safety Plan Check Engineer that affect the uses, or any part of the exterior design or appearance of the project as approved by the Director, and which are deemed necessary by the Department of Building and Safety for Building Code compliance, shall require a referral of the revised plans back to the Department of City Planning for additional review and sign-off prior to the issuance of any permit in connection with those plans.
- 8. **Expiration**. In the event that this grant is not utilized within three years of its effective date (the day following the last day that an appeal may be filed), the grant shall be considered null and void. Issuance of a building permit, and the initiation of, and diligent continuation of, construction activity shall constitute utilization for the purposes of this grant.

- 9. **Covenant.** Prior to the issuance of any permits relative to this matter, an agreement concerning all the information contained in these Conditions of Approval shall be recorded in the County Recorder's Office. The agreement shall run with the land and shall be binding on any subsequent owners, heirs or assigns. Further, the agreement must be submitted to the Department of City Planning for approval before being recorded. After recordation, a copy bearing the Recorder's number and date must be given to the Department of City Planning for attachment to the subject file.
- 10. **Indemnification and Reimbursement of Litigation Costs.** Applicant shall do all of the following:
- (i) Defend, indemnify and hold harmless the City from any and all actions against the City relating to, in whole or in part, or arising out of the City's processing and approval of this entitlement, including <u>but not limited to</u>, an action to attack, challenge, set aside, void, or otherwise modify or annul the approval of the entitlement, the environmental review of the entitlement, or the approval of subsequent permit decisions, or to claim personal property damage, including from inverse condemnation or any other constitutional claim.
- (ii) Reimburse the City for any and all costs incurred in defense of an action related to, in whole or in part, or arising out of the City's processing and approval of the entitlement, including but not limited to payment of all court costs and attorney's fees, costs of any judgments or awards against the City (including an award of attorney's fees), damages, and/or settlement costs.
- (iii) Submit an initial deposit for the City's litigation costs to the City within 10 days' notice of the City tendering defense to the Applicant and requesting a deposit. The initial deposit shall be in an amount set by the City Attorney's Office, in its sole discretion, based on the nature and scope of action, but in no event shall the initial deposit be less than \$25,000. The City's failure to notice or collect the deposit does not relieve the Applicant from responsibility to reimburse the City pursuant to the requirement in paragraph (ii).
- (iv) Submit supplemental deposits upon notice by the City. Supplemental deposits may be required in an increased amount from the initial deposit if found necessary by the City to protect the City's interests. The City's failure to notice or collect the deposit does not relieve the Applicant from responsibility to reimburse the City pursuant to the requirement in paragraph (ii).
- (v) If the City determines it necessary to protect the City's interest, execute an indemnity and reimbursement agreement with the City under terms consistent with the requirements of this condition.

The City shall notify the applicant within a reasonable period of time of its receipt of any action and the City shall cooperate in the defense. If the City fails to notify the applicant of any claim, action, or proceeding in a reasonable time, or if the City fails to reasonably cooperate in the defense, the applicant shall not thereafter be responsible to defend, indemnify or hold harmless the City.

The City shall have the sole right to choose its counsel, including the City Attorney's office or outside counsel. At its sole discretion, the City may participate at its own expense in the defense of any action, but such participation shall not relieve the applicant of any obligation imposed by this condition. In the event the Applicant fails to comply with this condition, in whole or in part, the City may withdraw its defense of the action, void its approval of the

entitlement, or take any other action. The City retains the right to make all decisions with respect to its representations in any legal proceeding, including its inherent right to abandon or settle litigation.

For purposes of this condition, the following definitions apply:

"City" shall be defined to include the City, its agents, officers, boards, commissions, committees, employees, and volunteers.

"Action" shall be defined to include suits, proceedings (including those held under alternative dispute resolution procedures), claims, or lawsuits. Actions includes actions, as defined herein, alleging failure to comply with <u>any</u> federal, state or local law.

Nothing in the definitions included in this paragraph are intended to limit the rights of the City or the obligations of the Applicant otherwise created by this condition.

### **FINDINGS**

#### General Plan/Charter Findings

1. **General Plan Land Use Designation.** The subject site is located within the area covered by the West Adams-Baldwin Hills-Leimert Community Plan adopted by the City Council on May 6, 1998. The Community Plan designates the subject site proposed for zone change as Low Medium II Residential with corresponding zones of RD1.5, RD2, RW2, and RZ2.5. The project site is zoned RD2 and is proposed for a zone change to RD1.5, both zones of which are consistent with the land use designation of Low Medium II Residential.

#### **General Plan Framework Element**

The Citywide General Plan Framework is a guide for communities to implement growth and development policies by providing a comprehensive long-range view of the City as a whole. The General Plan Framework establishes categories of land use including Single-Family Residential and Multi-Family Residential that are broadly described by ranges of intensity/density, heights, and lists of typical uses. The definitions reflect a range of land use possibilities found in the City's already diverse urban, suburban, and rural land use patterns.

The Citywide General Framework text defines policies related to growth and includes policies for land use, housing, urban form/neighborhood design, open space/conservation, economic development, transportation, and infrastructure/public services. The proposed project would be in conformance with several goals and objectives of the Framework as described below.

**Policy 1.3.1.** Require architectural compatibility and landscaping for new infill development to protect the character and scale of existing residential neighborhoods.

Policy 1.4.1. Promote greater individual choice in type, quality, price and location of housing.

#### GOAL 3C

Multi-family neighborhoods that enhance the quality of life for the City's existing and future residents.

**Objective 3.7:** Provide for the stability and enhancement of multi-family residential neighborhoods and allow for growth in areas where there is sufficient public infrastructure and services and the residents' quality of life can be maintained or improved.

**Policy 3.2.4.** Provide for the siting and design of new development that maintains the prevailing scale and character of the City's stable residential neighborhoods and enhance the character of commercial and industrial districts.

#### GOAL 4A

An equitable distribution of housing opportunities by type and cost accessible to all residents of the City.

**Objective 4.1:** Plan the capacity for and develop incentives to encourage production of an adequate supply of housing units of various types within each City sub region to meet the projected housing needs by income level of the future population to the year 2010.

**Policy 4.1.1.** Provide sufficient land use and density to accommodate an adequate supply of housing units by type and cost within each City sub-region to meet the twenty-year projections of housing needs.

#### Housing Element

**Objective 2.3:** Encourage the location of housing, jobs, and services in mutual proximity. Accommodate a diversity of uses that support the needs of the City's existing and future residents.

**Policy 2.3.1**: Encourage and plan for high-intensity residential and commercial development in centers, districts, and along transit corridors, as designated in the Community Plans and the Transportation Element of the General Plan, and provide for the spatial distribution of development that promotes an improved quality of life by facilitating a reduction of vehicular trips, vehicle miles traveled in order to mitigate traffic congestion, air pollution, and urban sprawl.

**Policy 2.3.3**: Encourage the development of new projects that are accessible to public transportation and services consistent with the community plans. Provide for the development of land use patterns that emphasize pedestrian/bicycle access and use in appropriate locations.

**Policy 2.1.4.** Enhance livability of neighborhoods by upgrading the quality of development and improving the quality of the public realm, including streets, streetscape and landscaping to provide shade and scale.

The project is a new multi-family residential building with 74 residential units. The development will replace an existing underutilized commercial building and surface parking lot with a well-designed project that enhances the surrounding multi-family neighborhoods. The project is an in-fill development that will complement other single-family and multi-family dwelling units and commercial uses along Stocker Street and nearby neighborhoods. The site has close proximity to local and rapid public transit routes, and the street level pedestrian access will enhance the public realm. In addition, the transparency on street facing elevations will bring natural daylight to the new dwelling units.

#### **Mobility Element**

The **Mobility Element** of the General Plan guides development of a citywide transportation system with emphasis on a multi-modal transportation infrastructure through advanced technology, reduction of vehicle trips, and focused growth in proximity to public transit. In response to the State's Complete Street mandate, the City's Mobility Plan 2035 established new street designations, re-classified each of the City's arterial streets and laid out a "complete street" policy framework. Whereas previous street designations and their corresponding dimensions, approved as part of the City's 1999 Transportation Element, reflected a focus on moving automobiles, the new expanded list of classifications now acknowledges the multi-modal role and objectives of complete streets. The new street standards are intended to reflect the variety of street dimensions that exist in today's actual physical street cross-sections. Revised standards are intended to lead to an overall preservation of existing roadway widths and widening of sidewalk widths.

The Mobility Plan 2035 includes goals that define the City's high-level mobility priorities. Each of the goals contains objectives and policies that guide the City's transportation goals. The proposed project would be in conformance with the following policies:

**Policy 1.2:** Complete Streets - Implement a balanced transportation system on all streets, tunnels, and bridges using complete streets principles to ensure the safety and mobility of all users.

**Policy 2.3**: Pedestrian Infrastructure - Recognize walking as a component of every trip, and ensure high quality pedestrian access in all site planning and public right-of-way modifications to provide a safe and comfortable walking environment.

**Policy 3.1**: Access for All - Recognize all modes of travel, including pedestrian, bicycle, transit, and vehicular modes - including goods movement - as integral components of the City's transportation system.

The Project advances these policies because it will be located nearby a major transportation corridor that provides substantial public transit opportunities.

#### Land Use Element – West Adams-Baldwin Hills-Leimert Community Plan

#### **Residential Policies and Objectives**

**Objective 1-1:** To provide for the preservation of existing housing and for the development of new housing to meet the diverse economic and physical needs of the existing residents and projected population of the Plan area to the year 2010.

**Policy 1-1.1**. Designate specific lands to provide for adequate multi-family residential development.

**Policy 1-1.3**. Require that new single-family and multi-family residential development be designed in accordance with the design standards.

**Objective 1-2**: To locate new housing in a manner which reduces vehicular trips and makes it accessible to services and facilities.

**Policy 1-2.1**. Locate higher residential densities near commercial centers, light rail transit stations and major bus routes where public service facilities, utilities and topography will accommodate this development.

**Policy 1-2.2**. Locate senior citizen housing and mixed income housing, when feasible, near commercial centers and transit and public service facilities.

**Policy 1-3.1.** Seek a high degree of architectural compatibility and landscaping for new and infill development to protect the character and scale of existing residential neighborhoods.

**Policy 1-3.2**. Consider factors such as neighborhood character and identity, compatibility of land uses, impact on livability, impacts on services and public facilities, and impacts on traffic levels when changes in residential densities are proposed.

Policy 1-3.3. Preserve existing views in hillside areas.

Objective 1-6: To limit the intensity and density in hillside areas.

**Policy 1-6.3**. Consider the steepness of the topography and the suitability of the geology in any proposal for development within the Plan area.

**Policy 1.6.4**. Require that any proposed development be designed to enhance and be compatible with adjacent development.

The development will replace an existing underutilized commercial building and surface parking lot with a project that is appropriate for the development pattern adjacent to this portion of Stocker Street. The project is an in-fill development that will complement the adjacent moderate density residential and commercial uses along Stocker Street and nearby neighborhoods. The site is located at the bottom of a sloped area, and the design and height of the project are such that the increased density will not impact the views of the skyline for residents on Don Tomaso Drive, located along the ridgeline above the project site. With street level pedestrian access, the project will upgrade the public realm and improve pedestrian comfort and safety. In addition, the transparency incorporated on street facing elevations will enhance livability and natural daylight for the new dwelling units.

The project provides new residential units in close proximity to existing jobs and services. There are multiple transportation opportunities in the subject site's immediate area -- currently, the Los Angeles Metropolitan Transportation Authority (Metro) routes a number of bus lines in close proximity to the project site. Consequently, reduced vehicular trips are anticipated due to the project site's location adjacent to these significant public transportation opportunities.

The project will not impact the historic character of the Sanchez Adobe, or Sanchez Ranch, located across the street from the proposed project at 3725 Don Felipe Drive. Parts of the structure were built as early as 1791, and it is considered by some to be the oldest building in Los Angeles. Although it has undergone much alteration in the past, it is a designated Los Angeles Historic Cultural Monument (No. LA-487), listed as of May 1990.

2. **Zone Change Findings.** Pursuant to Section 12.32 of the Municipal Code, and based on these findings, the recommended action to rezone the property is deemed consistent with public necessity, convenience, general welfare and good zoning practice.

#### **Public Necessity**

The recommended zone change from RD2-1 to RD1.5-1 is consistent with the General Plan Land Use Designation of Low Medium II Residential. The land use designation for the properties surrounding the project site along Don Tomaso Drive is also Low Medium II Residential, and across the street the land use designation is General Commercial and Medium Density Residential. Therefore, the proposed project is consistent with the existing land use and the surrounding land use development pattern. The proposed Zone Change will enhance the pedestrian experience, meet local housing needs, and provide a development compatible with the neighborhood's character.

The rezoning of the site to accommodate the conditioned project will be consistent with public necessity as it will increase the housing opportunities in the West Adams-Baldwin Hills-Leimert Community of Los Angeles. As conditioned, the design of the project will enhance the neighborhood and will contribute to the revitalization of the area. The Community Plan encourages multiple family residential developments in close proximity to community commercial centers and regional centers. There is a large Regional Center (Crenshaw Mall) located just to the east of the site along Stocker Street and Crenshaw Boulevard, along with many employment opportunities located nearby the site.

#### Convenience

The objectives of the West Adams-Baldwin Hills-Leimert Community Plan include providing adequate land for new multiple family residential units and designing new development to be compatible with adjacent residential neighborhoods. Changing the existing zone to RD1.5 will allow for the development of more housing units in an area that already provides multi-family housing. The Public Convenience is also served by centrally locating residential opportunities near a variety of employment and services, including Kaiser Hospital and other employment

centers. These opportunities increase pedestrian activity, which in turn benefits local businesses and neighborhoods.

#### General Welfare

The proposed project will promote general welfare of the community by the following:

- Help meet local housing needs
- Enhance the sense of community in the area by providing a unique, modern development
- Reduce dependency on the automobile by locating new housing near public transit and shopping, services and employment

#### Good Zoning Practice

The applicant has requested a Zone Change to RD1.5-1, which is consistent with the Low Medium II Residential land use designation. Based on the gross lot area of 82,933 square feet, the existing zoning of RD2-1 would allow 41 units, while the proposed zoning of RD1.5-1 would allow 55 units. Height District 1 allows a maximum height of 45 feet and a Floor Area Ratio (FAR) of 3:1. The requested Zone Change is in substantial conformance with the purposes, intent and provisions of the General Plan, and is consistent with good zoning practice because it will provide for development of a multi-family project that is complementary to the surrounding commercial and residential neighborhoods. The proposed Zone Change is consistent with the surrounding uses and development pattern, as surrounding zones are RD2-1, RD1.5-1, R1-1 and C2-1. Surrounding uses include medical offices, multi-family development, churches and the historic Sanchez Adobe, a Los Angeles Historic Cultural Monument No. LA-487. The project design provides a land use transition in scale, density and character to the multi-family and single family areas located to the west of its location. The proposed Zone Change will enhance the pedestrian experience, meet local housing needs, provide affordable housing, and provide a development compatible with the community.

- 3. **Site Plan Review Findings.** The applicant is requesting a Site Plan Review for a project which results in an increase of 50 or more residential units.
  - a. The project is in substantial conformance with the purposes, intent and provisions of the General Plan, applicable community plan, and any applicable specific plan.

As detailed above in the General Plan Text Findings section, the proposed project as conditioned is in compliance with the Land Use Chapter of the General Plan Framework; Housing Element, the Mobility Element, and the Land Use Element– West Adams-Baldwin Hills-Leimert Community Plan. The site is located within the South Los Angeles Alcohol Sales Specific Plan. However, the Specific Plan does not contain design regulations and/or guidelines.

The Citywide Design Guidelines serve to implement the Urban Design Principles of the General Plan Framework Element. The Citywide Design Guidelines carry out design objectives that maintain neighborhood form and character while promoting design excellence and creative infill development solutions. These Guidelines provide performance goals for new residential developments. As proposed and conditioned, the project will achieve a significant number of these Guidelines. The incorporation of these Guidelines will achieve improvements to the design of building façade, a break in building mass and scale, better form and function of common open space amenities on the ground floor and roof level, and ease of vehicular and pedestrian access. The West Adams-Baldwin Hills-Leimert Community Plan includes several objectives and policies that promote diverse housing opportunities, encourage the improvement of streetscape identity and character, and encourage pedestrian-oriented design and this project is consistent with these objectives and policies. The Urban Design Chapter of the West Adams-Baldwin Hills-Leimert Community Plan defines general policies and urban design standards for Multiple Family Residential development and for overall community design. The project is consistent with many of the Urban Design Policies for individual projects in the Community Plan that are intended to ensure that new projects are compatible with existing and future development on neighboring properties.

The project is consistent with the policy that multiple-family residential development be designed around a landscaped focal point or courtyard. The intent is to create a space around which the building is designed that serves as an amenity for residents and increases the quality of the environment. In addition, the design of all buildings shall be of a quality and character that improves community appearance by avoiding excessive variety and monotonous repetition. To achieve this, the volume of all buildings shall be composed of a variety of forms, contrasting shapes and shall employ attractive and complementary building materials and architectural features. The proposed project incorporates elements of good design that enhance the quality of life, promote sustainable development and neighborhood pride, and contribute to the quality of neighborhoods in the West Adams-Baldwin Hills-Leimert Community Plan Area.

b. The project consists of an arrangement of buildings and structures (including height, bulk and setbacks), off-street parking facilities, loading areas, lighting, landscaping, trash collection, and other such pertinent improvements that is or will be compatible with existing and future development on adjacent properties and neighboring properties.

The project is consistent with many of the Urban Design Policies for individual projects in the West Adams-Baldwin Hills-Leimert Community Plan that are intended to ensure that new projects are compatible with existing and future development on neighboring properties. The vertical elements are repetitive and provide articulation to the building façade and create a roof line that are compatible in height. In addition, the proposed project respects the views of the skyline for residents above the project site along Don Tomaso Drive, by utilizing the slope of the site to create a design that does not extend above the ridgeline. One pedestrian entryway is located on Don Felipe Drive. This provides access to the elevator, the parking garage, and the residential units.

Property immediately surrounding the site is zoned RD2-1, C2-1, RD1.5-1, and [Q]RD1.5-1-H. The Height District of 1 for the zones permits a maximum of 45 feet and 3:1 FAR for the RD zoning, and unlimited height for the C zoning. Uses include medical offices, multifamily development, churches. The R1-1 zoning is buffered by the RD1.5-1 zoned properties along Don Tomaso Drive. Therefore, the proposed project at a height of 45 feet is compatible with the surrounding neighborhood.

#### <u>Height</u>

The proposed project consists of a building that is four stories, approximately 45' in height. Height District 1 permits a maximum of 45 feet in height. Therefore, the project is within the allowable maximum height for the project site's zone, as well as the height of surrounding zone height districts.

#### Bulk/Massing

The proposed Project has two street facing facades. The façades of the proposed building are highly articulated with projecting balconies and offset vertical architectural façades to create visual interest and reduce bulk and massing. Furthermore, the main entryway of

the project has varying features that sets it apart from the façade of the building, creating a prominent entrance. There is also varied landscaping along the street frontage.

#### **Building Materials**

The primary components of the exterior façade consist of architecturally unique façade vertical plane differentials, projecting balconies, and varying colors and materials. The architectural components of the building are defined by a change in building material and through a change in architectural details. The main entrance of the building is framed by a recessed façade with a change in materials to anchor the overall design. Similarly, the ground floor of the building is defined by a change in façade materials and architectural fenestration.

#### Entrances

The primary pedestrian entrance is located on the ground floor along Don Felipe Drive. As recommended in the Residential Citywide Design Guidelines, the primary ground floor entrance is distinct and visible, with varying colors, a recessed façade, landscaping elements, and lighting to provide an inviting pedestrian experience.

#### Parking

The project proposes a minimum of 120 vehicle parking spaces. Further, the project provides a minimum of 74 long-term bicycle parking spaces and 13 short-term bicycle parking spaces. Parking will be provided in full conformance with LAMC requirements for residential uses.

#### Lighting

All pedestrian walkways and vehicle access points will be well-lit, and all outdoor lighting provided onsite will be shielded to prevent excessive illumination.

#### Landscaping

Various types of vegetation and trees are integrated into the design of the building façades to create a pedestrian-friendly ground floor that helps unify and bolster continuity between the neighborhood and the project site as a whole.

#### **Trash Collection**

The trash and recycling areas are located within the building and are not visible from public view.

c. The residential project provides recreational and service amenities to improve habitability for its residents and minimize impacts on neighboring properties.

The proposed multi-family residential project is required to provide a minimum of 9,150 square feet of open space pursuant to Section 12.21 G.2 of the Los Angeles Municipal Code. However, more open space is being provided than required, at 12,077 square feet. The project will provide a variety of amenities throughout the project site, such as a community room, recreation deck and open space courtyards. Therefore, the proposed project provides sufficient recreational and service amenities for its residents, minimizing any impacts on neighboring properties.

#### 4. CEQA Findings

A Mitigated Negative Declaration (ENV-2015-780-MND) was prepared for the proposed project. The MND was published on May 5, 2016 for a period of 20 days. During this period, two comment letters were received. One letter was submitted by the South Coast Air Quality Management

District (SCAQMD) and the other was submitted by a community member. As demonstrated below, the City has reviewed and considered the comments in both letters and finds that no new substantial evidence has been submitted that requires any revisions to the MND or otherwise draws into question the analysis and conclusions in the MND.

The SCAQMD expressed that the construction air quality impacts exceed the recommended regional daily threshold for Reactive Organic compounds (ROG), and that mitigation measures should be imposed to minimize the impact to a less than significant level. The environmental assessment was based upon a 127-unit project. However, the project being proposed is for 74 units. The MND includes mitigation measures that address the impacts of the project on Air Quality related to demolition, grading and construction activities, and these mitigation measures are included as environmental conditions of this entitlement.

The second letter, from a community member, addressed impacts related to hydrology and water quality and public services:

Hydrology and Water Quality: The commenter states that watershed quality and degradation have not been addressed. However, Section IX of the MND addresses impacts through existing Regulatory Control Measures (RCM), which require the applicant to obtain coverage associated with Construction and Land Disturbance Activities under the State Water Resources Control Board National Pollutant Discharge Elimination System (NPDES) General Permit for Storm Water Discharges, prior to issuance of a grading permit. The Waste Discharge Identification Number is to be provided to the City of Los Angeles to demonstrate proof of coverage under the Construction General Permit. Additionally, a Storm Water Pollution Prevention Plan is to be prepared and implemented for the proposed project in compliance with the requirements of the Construction General Permit. Prior to issuance of grading permits, the Applicant is also required to submit a Low Impact Development Plan and/or Standard Urban Stormwater Mitigation Plan (SUSUMP) to the City of Los Angeles Bureau of Sanitation Watershed Protection Division for review and approval. The proposed project is not anticipated to diminish watershed quality, as it will be required to comply with the city's recent regulations, which provide for greater use of water conservation measures.

*Public Services*: The commenter states that fire safety is an issue and that personnel and equipment needs should be addressed. Section XIV.a of the MND addresses fire protection and emergency services. There are existing fire stations in close proximity to the project site that are already serving this area. Therefore, there would be no need to expand or build new fire stations. The Los Angeles Fire Department can shift resources to meet local demands for fire protection and emergency services if need be. The project is located in a High Fire Severity Zone, and as indicated in the MND, is required to comply with the Brush Clearance requirements of the Fire Code.

On the basis of the whole of the record before the lead agency including any comments received, the lead agency finds that, with imposition of the mitigation measures described in the MND, there is no substantial evidence that the proposed project will have a significant effect on the environment. The attached Mitigated Negative Declaration reflects the lead agency's independent judgment and analysis. The records upon which this decision is based are with the Environmental Review Section of the Planning Department in Room 750, 200 North Spring Street.

### PUBLIC HEARING AND COMMUNICATIONS

The Public Hearing on this case was held at Los Angeles City Hall, 200 North Spring Street, 10<sup>th</sup> Floor Hearing Room 1020, Los Angeles, CA 90012 on Wednesday, June 29, 2016, at 10:00 AM.

- 1. Present: 31 people signed in at the Public Hearing.
- 2. Speakers: 22 speakers provided testimony.
- 3. The project's architect, representative, and owner, described the project and the requested entitlements

### Summary of Public Hearing

The Planning Deputy from Council District 8 was in attendance as was the chair of the Planning and Land Use Beautification Committee of the Empowerment Congress West Area Neighborhood Council.

The applicant described the project, explaining that the project would provide needed housing units in the area. He referenced the new Kaiser Hospital building nearby at Crenshaw Boulevard and Marlton Street, stating that the new housing project would attract workers from this job center. They also mentioned a community benefits package that would be offered. The owner stated that at 83,000 square feet, the lot is an appropriate size for the density he is proposing. Carl Morgan, chair of the Land Use Beautification Committee of the Neighborhood Council, stated their support of the project for a maximum of 82 units, as the proposed 127 units is too dense.

The project's architect then responded to the speakers' comments and questions. At the end of the Public Hearing, the Planning Deputy from Council District 8 stated that he understands the community concerns, and that he would like to open up a dialogue with community members and the Councilman.

The primary comments include:

<u>Traffic and Circulation</u>: Speakers voiced concerns about the potential increase in population and vehicular traffic in the area due to the proposed project and its impact on the already congested area. Traffic on Stocker is already at capacity, with many accidents occurring. There is congestion due to delivery trucks that must park in a travel lane. The traffic study from 2015 should be updated, and congestion and traffic flow on Marlton/Don Felipe should be addressed.

<u>Density and Scale</u>: This section of Stocker Street is not conducive to supporting this large scale project. We appreciate the developer changing the design, but it is too dense for this area and should be a maximum of 82 units, as proposed originally. They referenced the 74-unit condo building located on the south side of Stocker in unincorporated county area as more appropriate. Some speakers mentioned their concern that the City would allow a "spot zoning" action to take place, re-zoning to R3 when surrounding properties are zoned RD1.5 and RD2. The General Plan Amendment and Zone Change proposed do not benefit the neighborhood, and would grant an advantage to one developer.

<u>Impacts of Multiple Projects in Area</u>: Businesses and others along Stocker were not consulted, and they should be. Those located in unincorporated county were not included in discussions with developer. The commenter was concerned about the development of multiple projects in the area (such as a hotel), and resulting traffic congestion.

<u>High Fire Hazard</u>: The site is located in a High-fire Severity zone, thus fire hazard is a real threat. The dry brush on the adjacent hillside does not make this a good site for a project of this density.

<u>Neighborhood Historic Character</u>: The Sanchez Adobe located across the street from the project on Don Felipe Drive is over 200 years old and is a registered City of Los Angeles Cultural Monument. The historic character of this building will be impacted by the proposed design.

#### **Communications Received**

There were 18 letters and email communications received regarding the project. These addressed concerns related to building design, setbacks, tenant and guest parking, density, quality of the development, safety, security, emergency services, traffic, ingress and egress, affordable housing, open space, noise and obstruction of views

#### LEGAL DESCRIPTION:

#### File No: 08011471

#### EXHIBIT "A"

If that certain real property situated in the County of Los Angeles, State f California, described as follows:

Records, of all petroleum, oil, gas naphtha, asphaltum, brea and other minerals within or underlying said land not included within the boundaries of the land described as Parcel "Do' in the deed to Crenshawboundaries of the land described as Parcel "D" in the deed to Crenshaw-La Brea Company, a corporation, recorded April 22, 1947 as Document No. 1204 in Book 24497 Page 230, Official Records, without however, any right to re-enter or use the surface of said Parcel "D" or any portion of the subsurface thereof to a depth of 200 feet from the surface, as reserved by Dextra Baldwin, and Raymond L. Kinsley, as Trustees under Trust created by the last will and testament of Anita M. Baldwin, deceased, in said deed recorded in Book 24497 Page 230, Official Records, but without the right to use the surface or any portion of the subsurface thereof to a depth of 200 feet from the surface of said land, as conveyed by Charles H. Church, as Trustee, to the record owners of said land, by deed recorded February 10, 1950 in Book 32245 Page 212, Official Records.

Official Records.

CLTA Preliminary Report Form - Modified (11-17-06)

# THE AMALFI APARTMENTS 3831 STOCKER ST. LOS ANGELES CA.

That portion of Lot 62 of Tract No. 14645, in the City of Los Angeles, County of Los Angeles, State of California, as per map recorded in Book 350 Pages 1 through 4 inclusive, of Maps, in the office of the County Recorder of said County, and that portion of Rancho Cienega O'Paso De La Tigera, in the City of Los Angeles, County of Los Angeles, State of California, as shown on the map of said Rancho, recorded in Book 1 Page 259 of Patents, in the office of the County Recorder of said County, described as a whole as follows:

County, described as a whole as follows: Beginning at the Northwesterly terminus of that certain curve in the Northeast boundary of Lot 62 of Tract No. 14645, said curve being concave to the Southeast, having a radius of 30.00 feet and a length of 45.91 feet; thence tangent to said curve. North 41° 46' 04'' West along the Northeast line of said Lot 62, a distance of 290.88 feet; thence South 50° 24' 02' West 165.56 feet to a point on a curve in the Easterly line of Parcel 2, as described in the deed to Home Building and Loan Association, recorded June 5, 1950 in Book 33301 Page 362, Official Records, said curve being concave to the West and a having a radius of 219.00 feet, a radial to said point bears South 50° 24' 02'' West; thence South 33° 00'' 00'' West 146.74 feet; thence South 65° 04' 92'' East 42.61 feet to the Northwesterly line of Stocker Street, 80 feet wide, as described in the deed to the Const pales, recorded in Book 14958 Page 83, Official Records; thence Northeasterly along said Northwesterly line to the most Southerly corner of said Lot 62, said point being the point of beginning of the first mentioned curve above; thence along said curve, 45.91 feet to the point of beginning. Excent thereform all netroleum oil case pathta asphätum, braa and

Except therefrom all petroleum, oil, gas, naphtha, asphaltum, brea and other hydrocarbons and all other minerals within or underlying that portion of said land lying within the boundaries of the land described as Parcel "D" in deed to Crenshaw-La Brea Company, a corporation, recorded April 22, 1947 as Document No. 1204 in Book 24497 Page 230, recorded April 22, 1947 as Document No. 1204 in Book 24497 Page 230, Official Records, without, however, any right to re-enter or use the surface of said Parcel "D" or any portion of the subsurface thereof, to a depth of 200 feet from the surface, as reserved by Dextra Baldwin Dex, Baldwin M. Baldwin, and Raymond L. Kinsley, as Trustees under the Trust created by the last will and testament of Anita M. Baldwin, deceased in said deed.

Also except therefrom an undivided one-half interest, as excepted by Charles H. Church, Trustee, under Declaration of Trust dated November 30, 2948 in deed recorded May 19, 1949 in Book 30124 Page 18, Official CUTA Preliminary Report Form - Modified (11-17-6

#### File No: 08011471

The right to enter or use the surface or subsurface of said land to a depth of 200 feet was relinquished by Quitclaim Deed from Chas H. Church, Trustee, recorded February 10, 1950, in Book 32246 Page 212, c

Assessor's Parcel Number: 5026-001-002

#### ALLOWABLE BLDG HEIGHT: 45'-0" PER HEGHT DISTRICT

TOTAL BICYCLE PARKING REQUIRED:

PROPOSED BLDG. HEIGHT: 45'-0"

ALLOWABLE DWELLING UNITS:

PROPOSED DWELLING UNITS:

**OPEN SPACE REQUIREMENTS:** 

TOTAL OPEN SPACE PROVIDED:

COMMUNITY ROOM(S)

TOTAL REQUIRED:

RECREATION DECK

PARKING REQUIREMENTS:

20 UNITS @ 1/UNIT

8 UNITS @ 2/UNIT

46 UNITS @ 1.5/UNIT

UPPER LEVEL:

LONG TERM: 74

SHORT TERM: 13

TOTAL:

1 BEDROOMS: 46 UNITS

20 UNITS < 3 HABITABLE ROOMS

46 UNITS = 3 HABITABLE ROOMS

8 UNITS > 3 HABITABLE ROOMS

SINGLES:

TOTAL:

TOTAL

2 BEDROOMS:

82.933 SF / 1500 SF = 55 UNITS

ALLOWABLE UNITS W/ 35% DENSITY BONUS = 74

20 UNITS

8 UNITS

= 2,000 SF

= 5,750 SF

= 1,400 SF

= 9,150 SF

= 10,546 SF

= 1,531 SF =12,077 SF

= 20 STALLS

= 69 STALLS

= 16 STALLS

74 UNITS

TOTAL PARKING REQUIRED = 105 STALLS

TOTAL PARKING PROVIDED = 120 STALLS

**17 COMPACT** 

49 STANDARD

22 COMPACT

120 STALLS

LOWER LEVEL: 32 STANDARD



08-29-16

# s cal

#### ARCHITECTURE PLANNING

3831 W. STOCKER ST.

5026-001-002

82.933 SF

R-2/S-2

NUMBER OF STORIES: 3 LEVELS OF TYPE 5

**REQUIRED SETBACKS (BASED ON RD-1.5 ZONE)** 

SIDES: 7'-0" (FOR 4 STORY BUILDING)

49'-10"

8'-0"

LOWER LEVEL PARKING

UPPER LEVEL PARKING

RENTABLE

= 12,786 SF

= 49.050 SF

LOS ANGELES, CA. 90008

3:1 (HEIGHT DISTRICT 1)

ABOVE GRADE TYPE 1 CONSTRUCTION

=20,831 SF

23,235SF

= 37,290 SF

= 58,121 SF

TOTAL FLOOR

22,534 SF

16,043 SF

61.812 SF

2013 CALIFORNIA BUILDING

CONSTRUCTION O/ 1 LEVEL OF

RD2-1 (PROPOSED CHANGE TO RD 1.5)

PROJECT ADDRESS:

ALLOWABLE F.A.R.:

PARCEL AREA:

BUILDING CODE:

OCCUPANCY TYPE:

FRONT: 15'-0"

REAR: 15'-0"

REAR:

SIDES:

PARKING AREA:

TOTAL:

**RESIDENTIAL AREA:** 

LEVEL 3:

TOTAL:

LEVEL 1= 17,719 SF

LEVEL 2: = 18,545 SF

**PROPOSED SETBACKS:** 

FRONT: 15'-0"

APN:

ZONE:

# **EXHIBIT A**

**PROJECT PLANS** CPC-2015-779-GPA-ZC-DB-SPR


Sheet List				
Sheet Number Sheet Name				
1	TITLE SHEET			
<b>\-1</b>	SITE PLAN			
	LOWER PARKING LEVEL			
	UPPER PARKING LEVEL			
	LEVEL 1 PLAN			
	LEVEL 2 PLAN			
	LEVEL 3 PLAN			
	ROOF PLAN			
	TYPICAL UNIT PLANS			
	BUILDING SECTIONS			
.1	LONG. SECTION			
	STOCKER ELEVATION			
	DON FELIPE ELEVATION			
	RENDERING			
0	RENDERING			
1	RENDERING			
-1	LANDSCAPE PLAN			
-1	LANDSCAPE PLAN			
-2	LANDSCAPE PLAN			

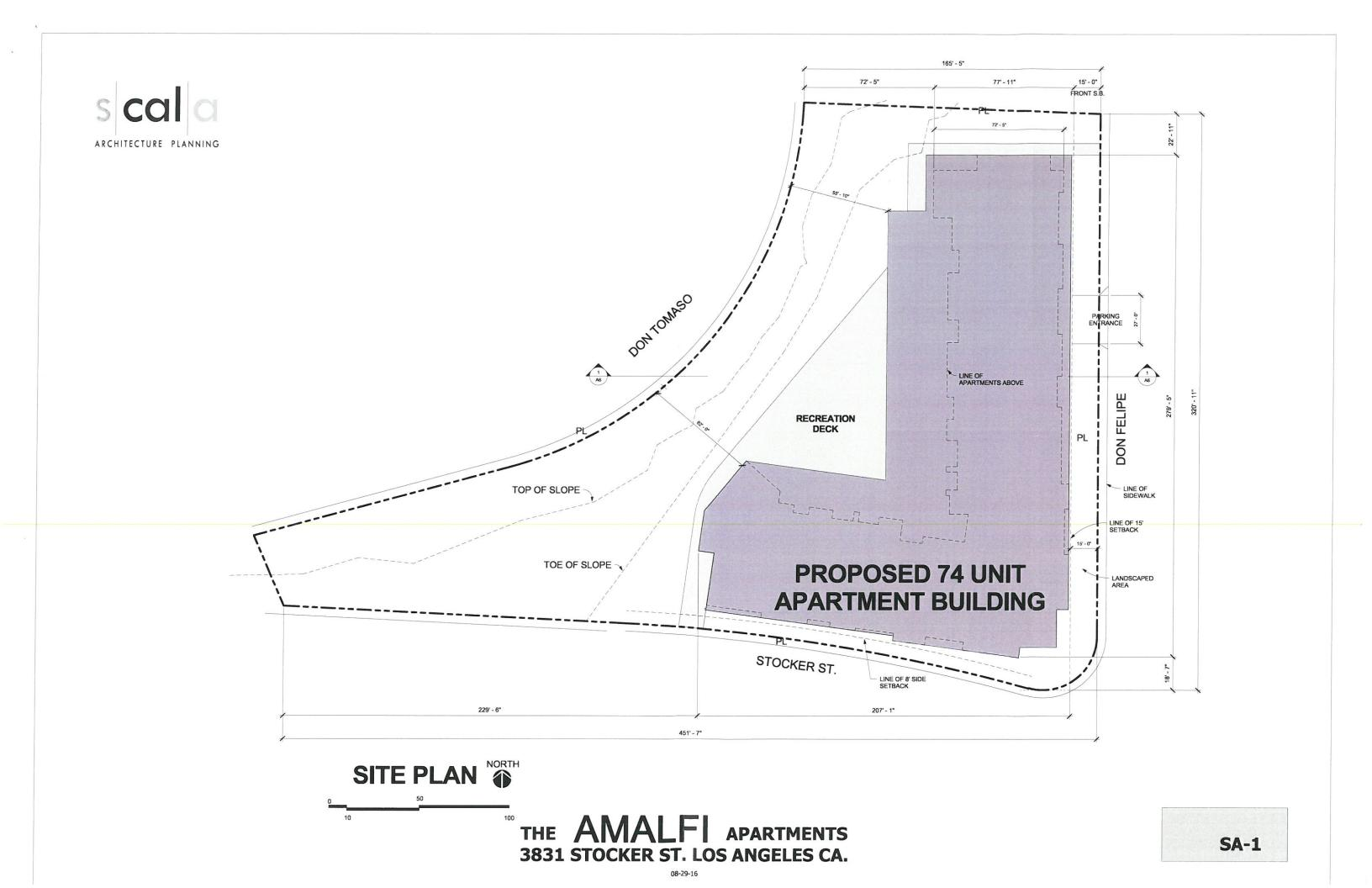
#### **ROJECT DIRECTORY**

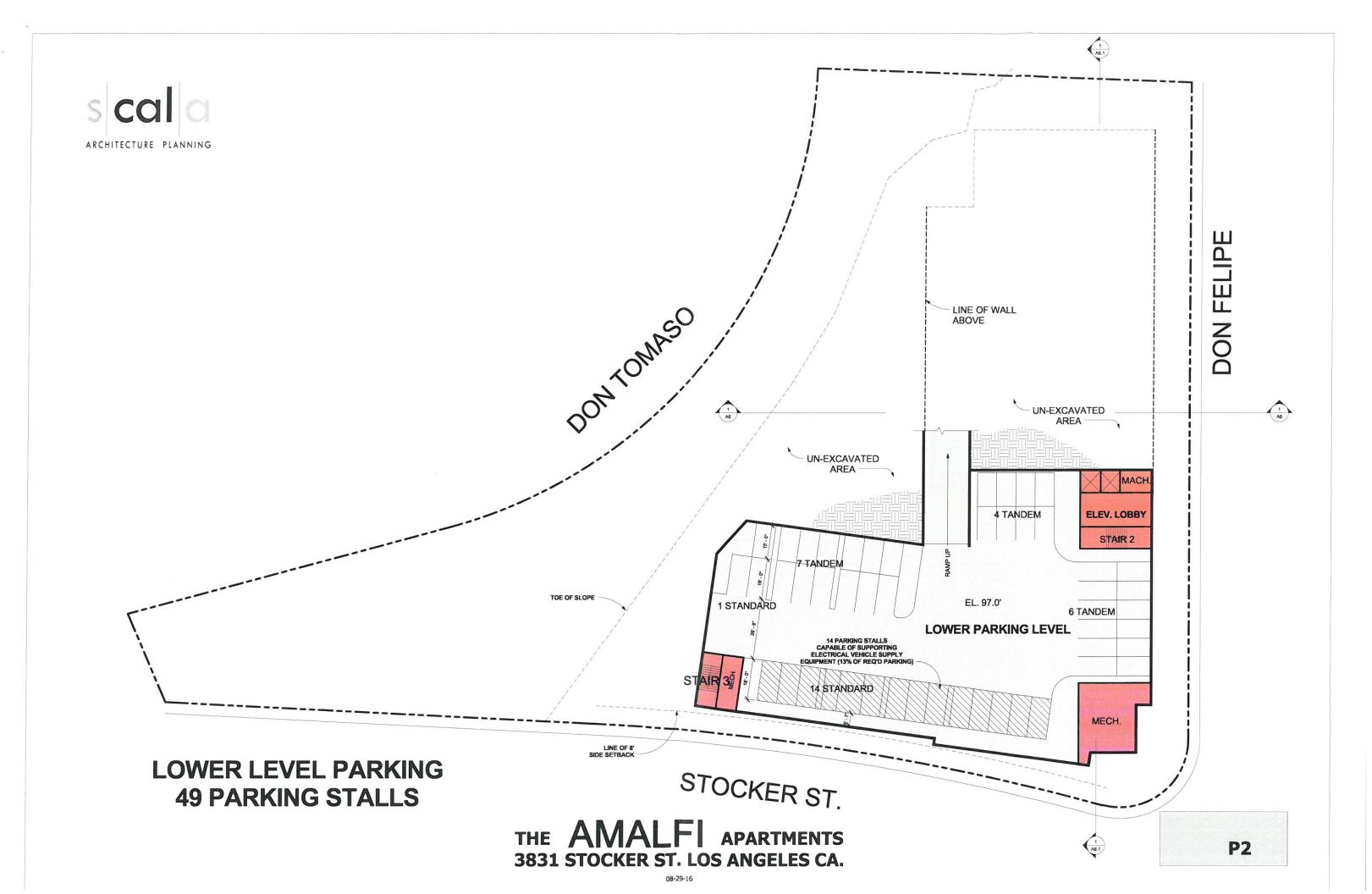
NOM REAL ESTATE INVESTMENTS INC. EVERLY HILLS, CA. 90212

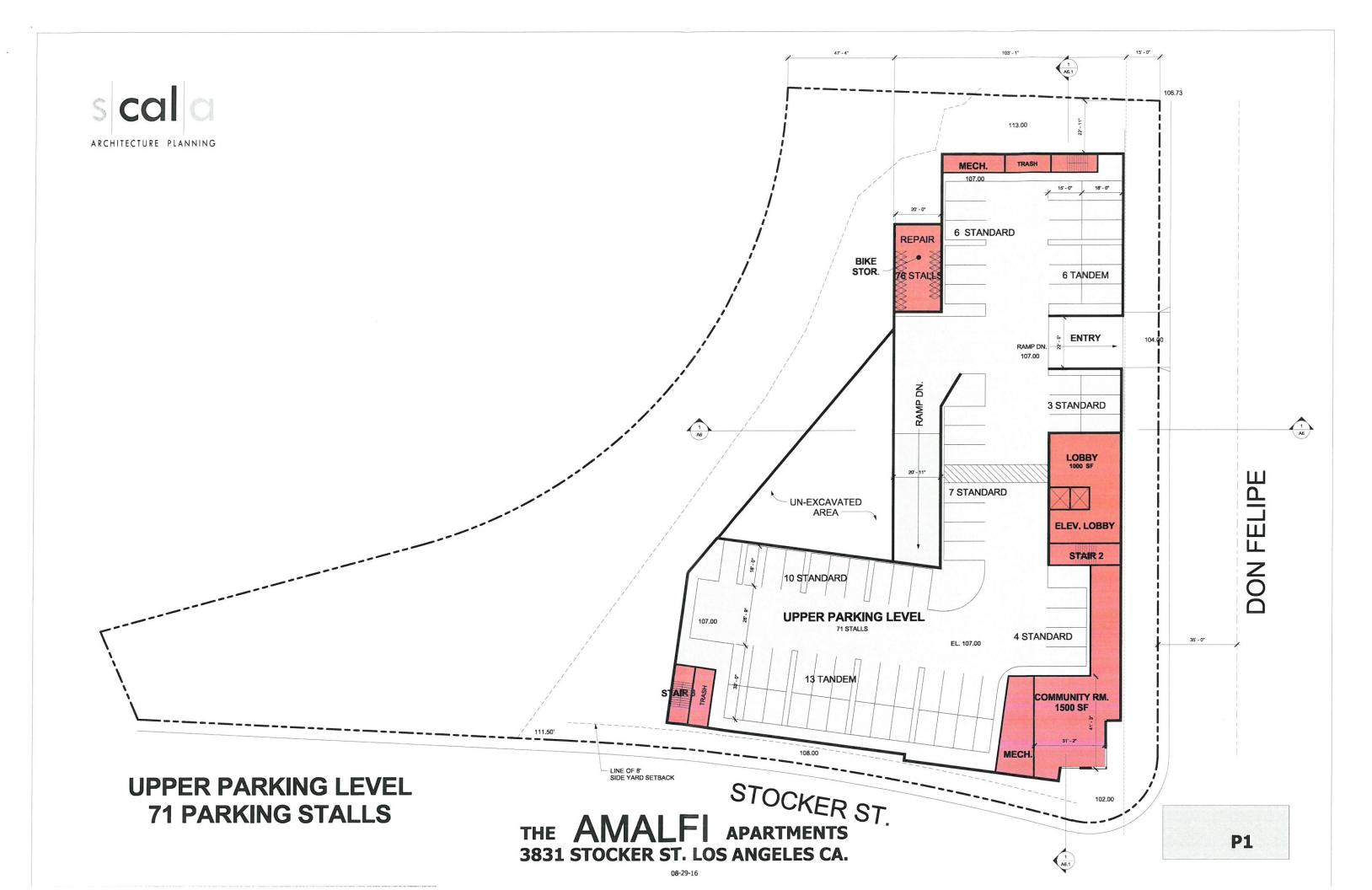
RCHITECT: DUTHERN CALIFORNIA ARCHITECTS 199 OVERI AND AVE #100 DS ANGELES, CA. 90064 DN WALTERS 310.600.6502

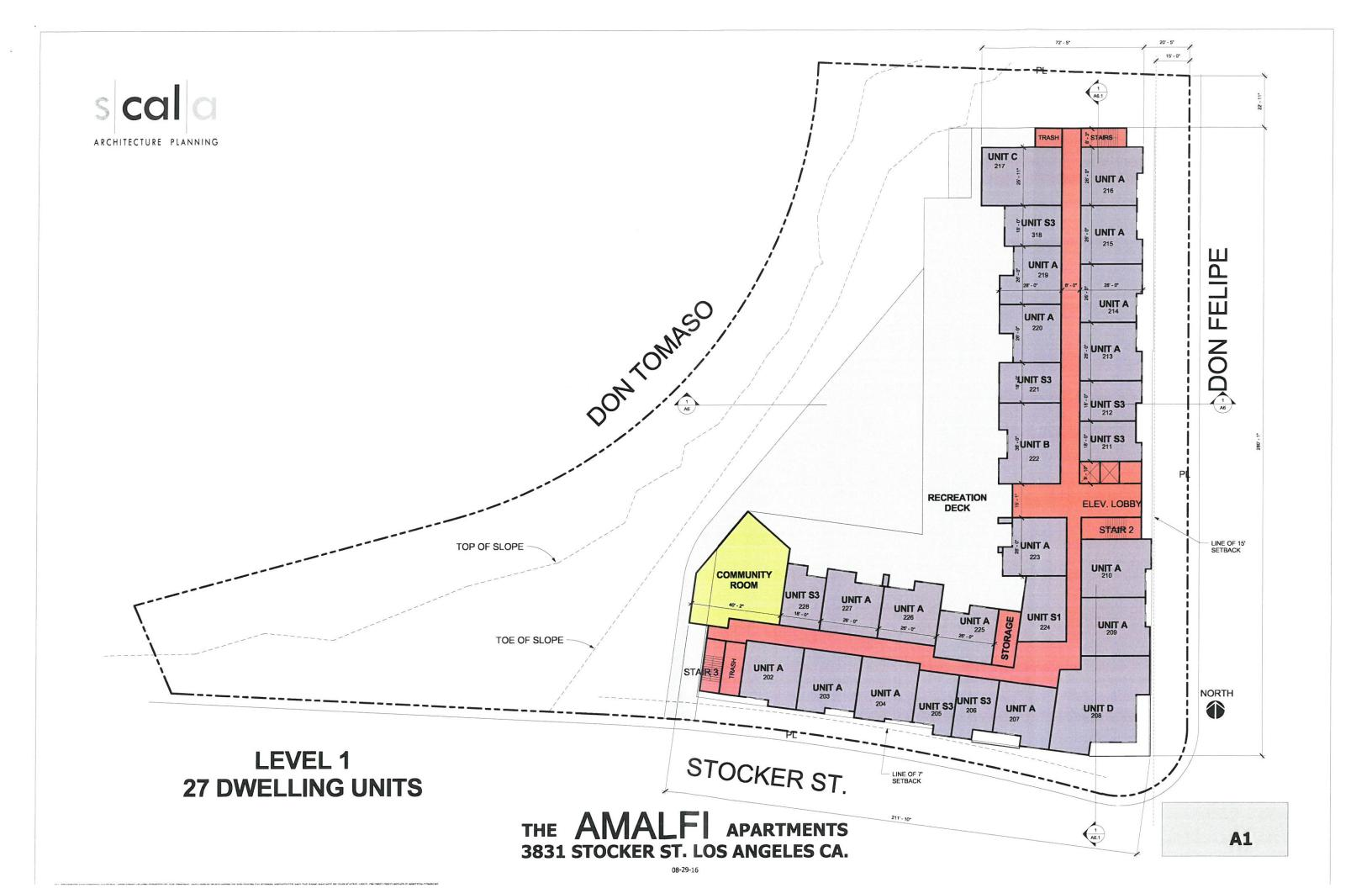
ANDSCAPE ARCHITECT: QLA INC. 0 N. PALM ST. SUITE B REA CA. 92821 12.905.0800

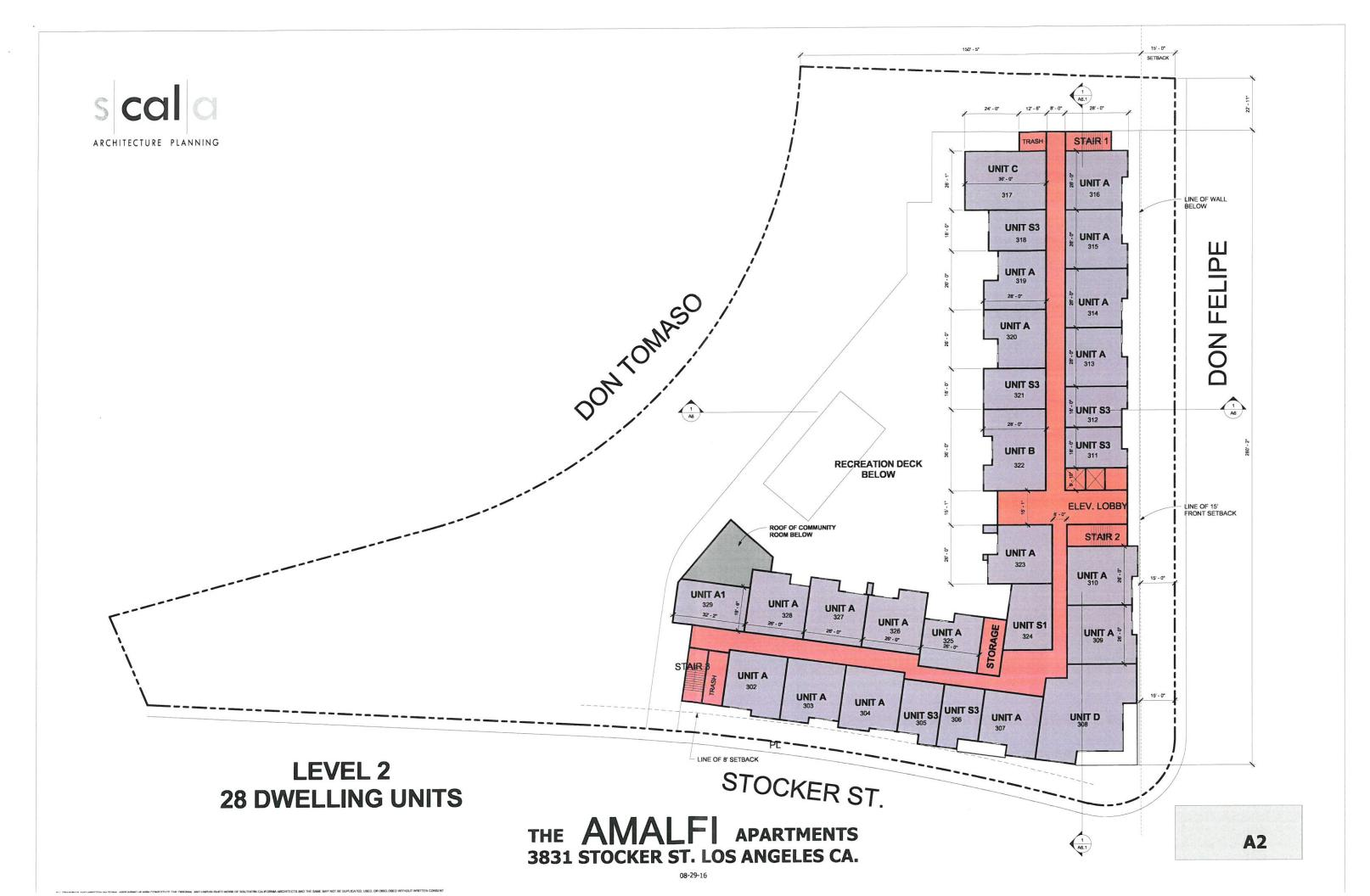


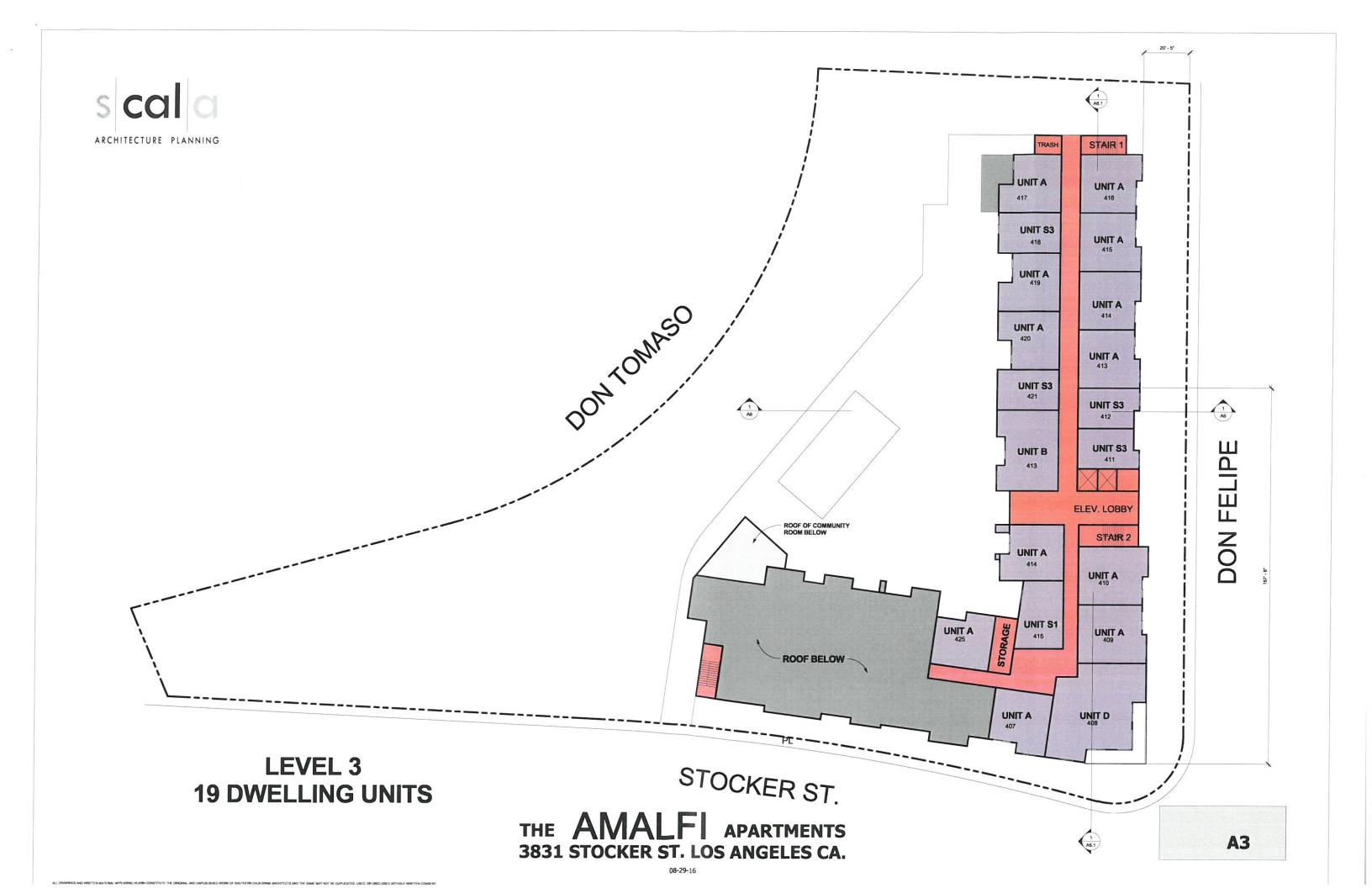


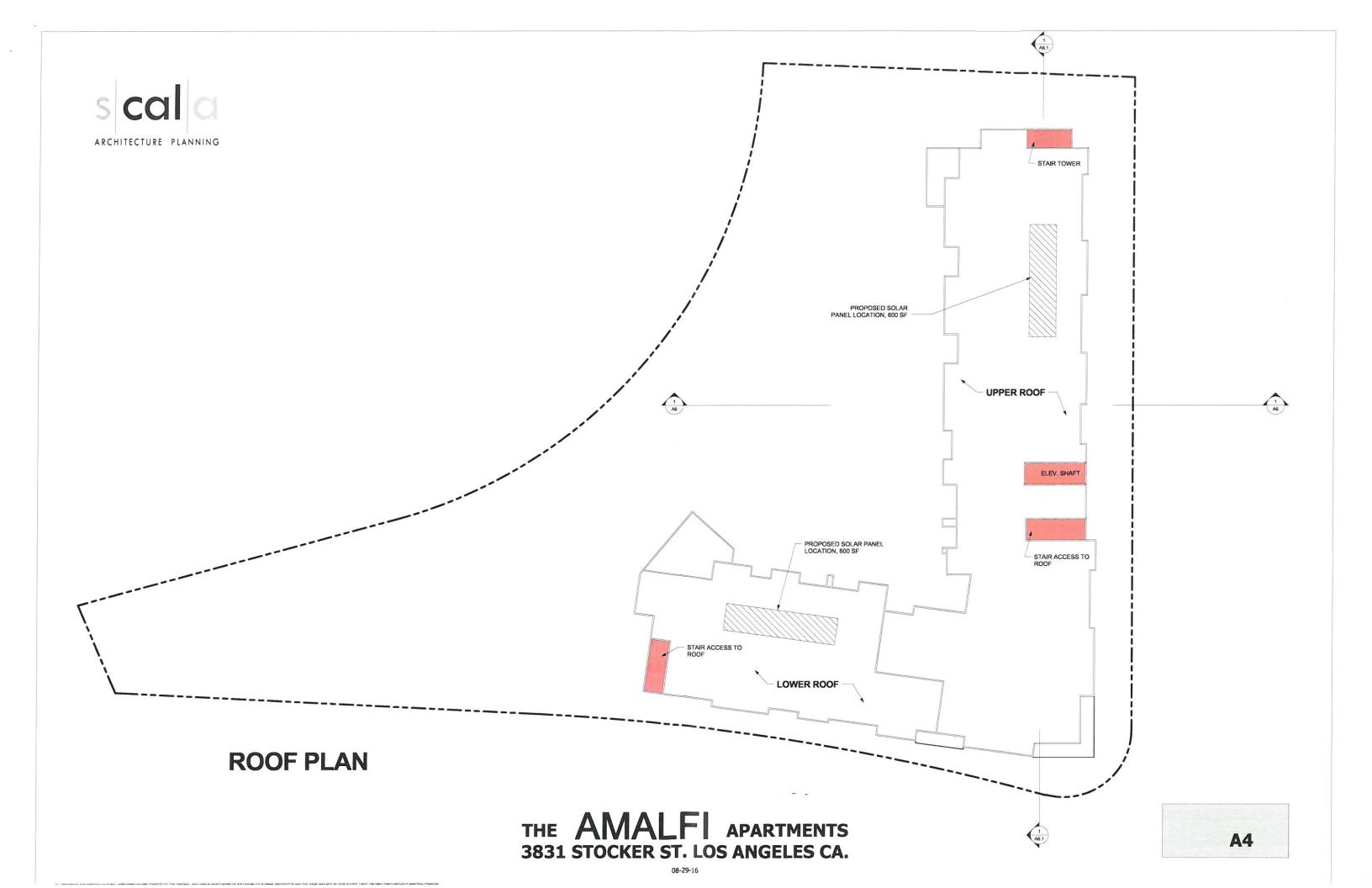




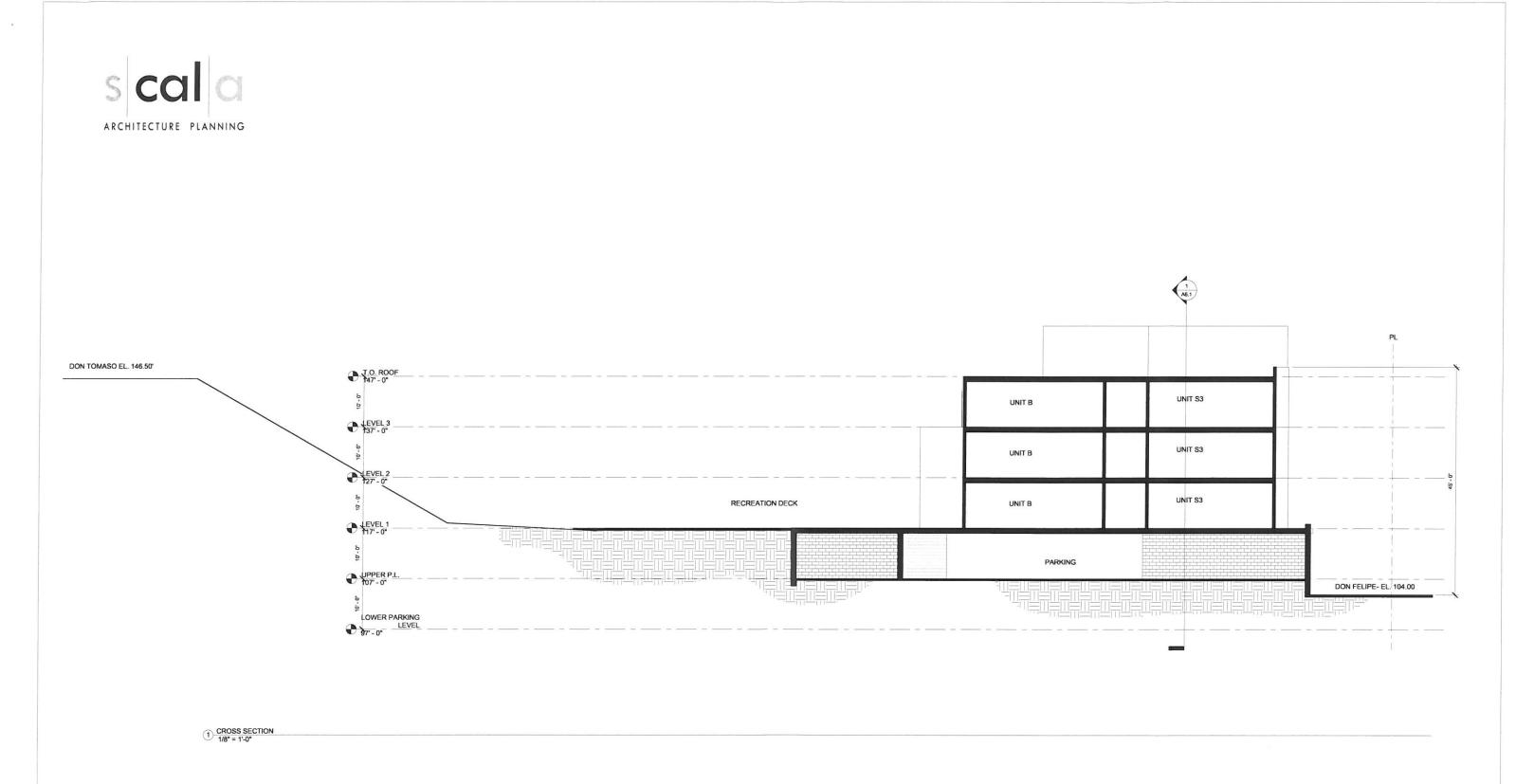






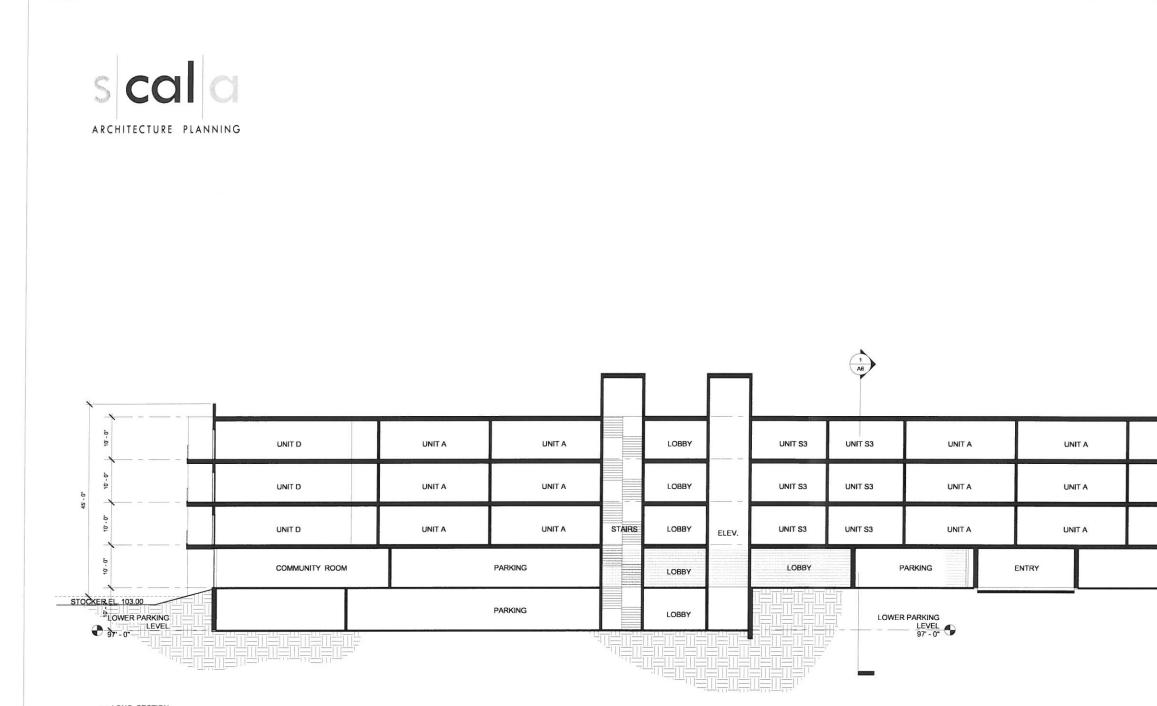






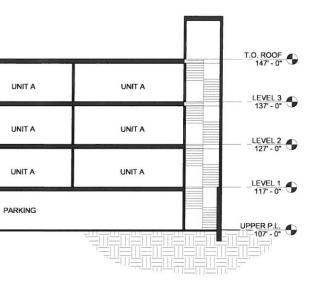







1 LONG. SECTION









# **STOCKER ELEVATION**



EDULE					
RER	STYLE / CAT. NO.	COLOR/REMARKS			
ROVED EQUAL	SAND FINISH	COLOR- SHERWIN WILLIAMS SW-7005 PURE WHITE			
OVED EQUAL	SAND FINISH	COLOR- SHERWIN WILLIAMS SW-6129 RESTRAINED GOLD			
ROVED EQUAL	Sand Finish	COLOR- SHERWIN WILLIAMS SW-7073 NETWORK GRAY			
		BRUSHED ALUMINUM			
OVED	TUSCANY SERIES	EXTERIOR FRAME COLOR - BRONZE			
JAL)	EXTRUDED ALUMINUM FRAME	BRONZE POWDER COAT			







# **DON FELIPE ELEVATION**



	EXTERIOR FINISH SCHEDULE						
	DESCRIPTION	MANUFACTURER	STYLE / CAT. NO.	COLOR/REMARKS			
A1	7/8" EXT. CEMENT PLASTER	LA HABRA OR APPROVED EQUAL	SAND FINISH	COLOR- SHERWIN WILLIAMS SW-7005 PURE WHITE			
A2	7/8" EXT. CEMENT PLASTER	LA HABRA OR APPROVED EQUAL	SAND FINISH	COLOR- SHERWIN WILLIAMS SW-6129 RESTRAINED GOLD			
A3	7/8" EXT. CEMENT PLASTER	LA HABRA OR APPROVED EQUAL	Sand Finish	COLOR- SHERWIN WILLIAMS SW-7073 NETWORK GRAY			
с	METAL RAILING			BRUSHED ALUMINUM			
D	DUAL GLAZED VINYL DOORS/WINDOWS	MILGARD (OR APPROVED EQUAL)	TUSCANY SERIES	EXTERIOR FRAME COLOR - BRONZE			
E	STOREFRONT GLAZING	KAWNEER (OR APPROVED EQUAL)	EXTRUDED ALUMINUM FRAME	BRONZE POWDER COAT			

**A8** 

# THE AMALFI APARTMENTS 3831 STOCKER ST. LOS ANGELES CA.














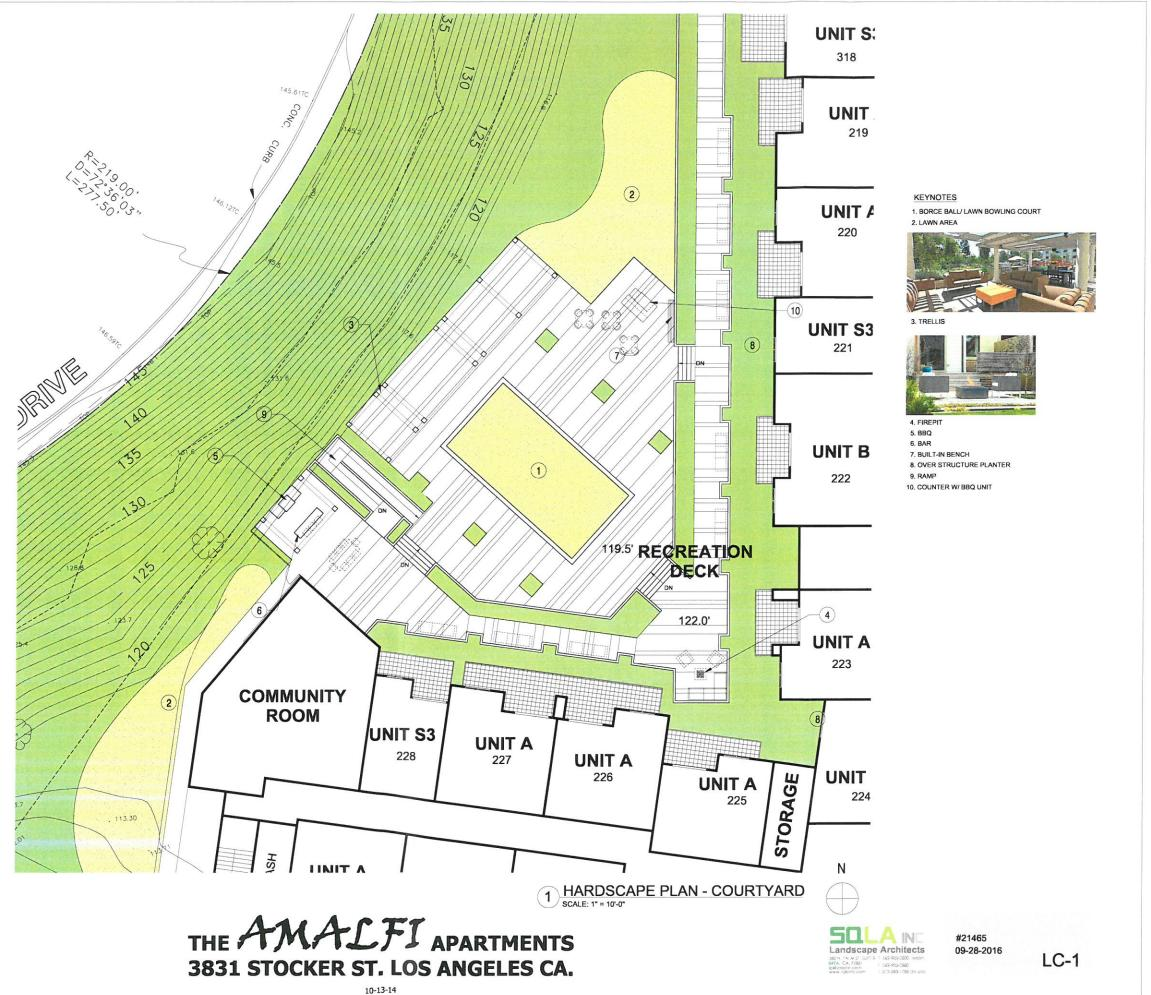






IS AND WRITTEN MATERIAL APPEARING HEARIN CONSTITUTE THE ORIGINAL AND UNPURLISHED WORK OF SOUTHERN CALIFORNIA

CTS AND THE SAME MAY NOT BE DUPLICATED, USED, OR DISCLOSE



NOTE: THIS IS NOT A BOUNDARY SURVEY & NO SURVEY MONUMENT WAS SET ON THE GROUND.



THE AMALFI APARTMENTS 3831 STOCKER ST. LOS ANGELES CA.

#21465 09-28-2016

562-905-0880 213-383-1798 [Slov LP-1



```
TREE LEGENDS
```

THIS IS NOT A BOUNDARY SURVEY & NO SURVEY MONUMENT WAS SET ON THE GROUND.



THE AMALFI APARTMENTS 3831 STOCKER ST. LOS ANGELES CA.

10-13-14

#### TREE LEGENDS



TERRACE PROMENADE TREE TIPUANA TIPU

OR TABEBUIA IPE PINK TRUMPET TREE EVERGREEN GROVE TREE ELALEUCA QUINQUENERVI

POOL ENCLOSURE TREE FICUS MICROCARPA 'NITIDA' INDIAN LAUREL FIG



CIDUOUS GROVE TRE KGO BILBOA DAMBAR STYRACIFLUA 'PALO ALTO ALTO SWEETCLIM



ILLSIDE CONIFEROUS GROVE TREE PINUS HALEPENSIS

BUILDING FACADE GROVE TREE TRISTANIA CONFERTA BRISBANE BOX

DRNER / ENTRANCE ACCENT TREE RCIDIUM 'DESERT MUSEUM' LO VERDE



WEW STREET TREE STOCKER ST. ) ER CITY OF LA URE



XISTING TREE

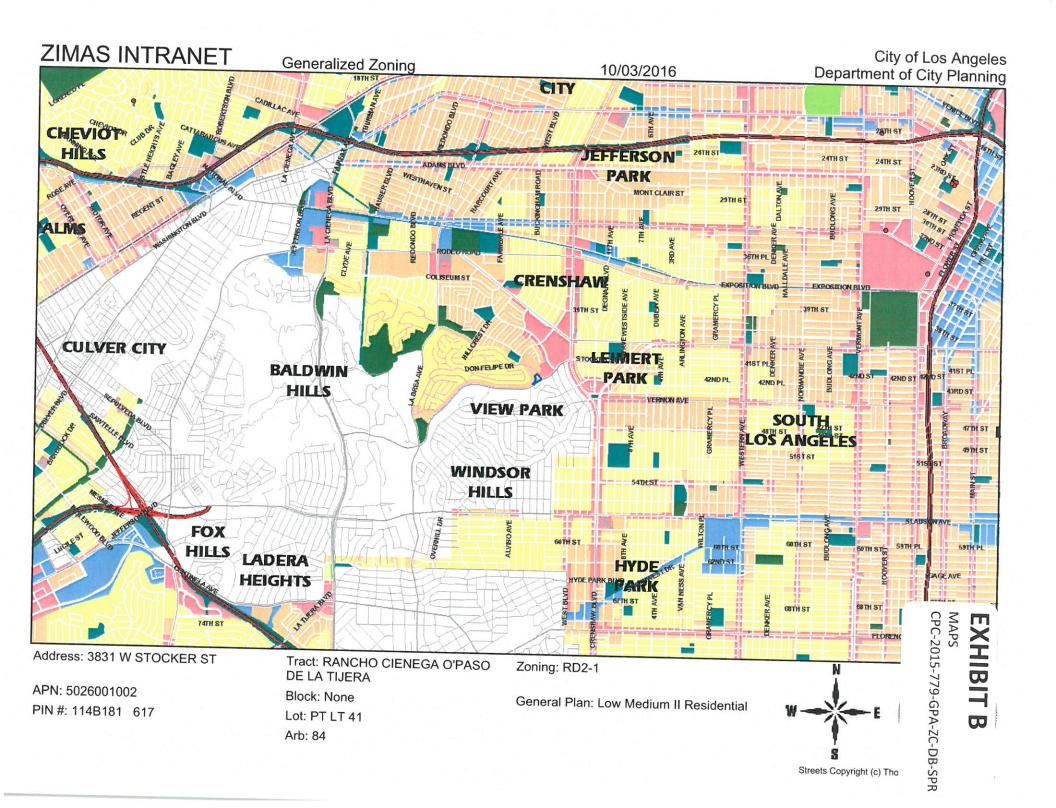
PLANTING AREA

LAWN AREA

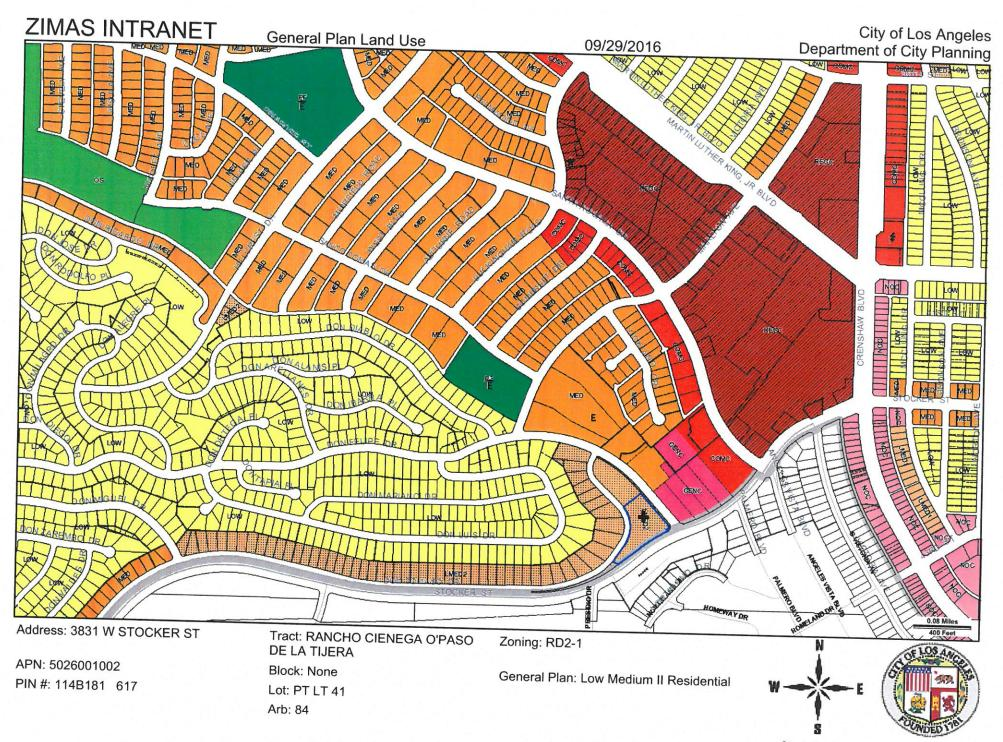


#21465 09-28-2016

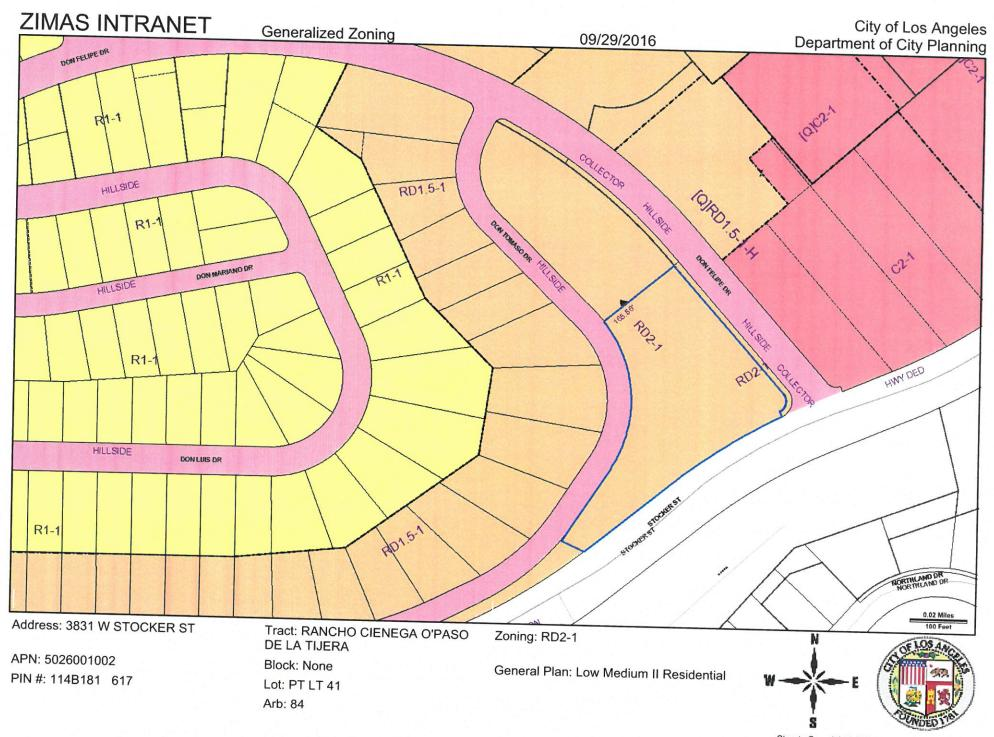








Streets Copyright (c) Thomas Brothers Maps, Inc.



**EXHIBIT C** 

CITY OF LOS ANGELES FICE OF THE CITY CLERK ROOM 395, CITY HALL

#### OFFICE OF THE CITY CLERK ROOM 395, CITY HALL LOS ANGELES, CALIFORNIA 90012 CALIFORNIA ENVIRONMENTAL QUALITY ACT PROPOSED MITIGATED NEGATIVE DECLARATION

 LEAD CITY AGENCY
 COUNCIL DISTRICT

 City of Los Angeles
 CD 8 - MARQUEECE HARRIS-DAWSON

 PROJECT TITLE
 CASE NO.

 ENV-2015-780-MND
 CPC-2015-779-GPA-ZC-DB-SPR

 PROJECT LOCATION
 CPC-2015-779-GPA-ZC-DB-SPR

#### PROJECT LOCATION

3831 STOCKER STREET

#### PROJECT DESCRIPTION

The proposed project is the construction of a 117,515-square-foot 56-foot tall residential building with 127 units, 215 vehicle parking spaces in one level of at-grade parking and one level of subterranean parking, and 140 bicycle parking spaces. The project will also include approximately 22,277 square feet of open space. A project Design Feature is included preserve the view of the downtown Los Angeles skyline from the top of the hillside, and mitigate impacts related to views from the hillside. This feature includes a roof top open space located approximately in the center of the building, and measuring 72 feet by 64 feet 9 inches.

The project requests a General Plan Amendment from Low Medium II Residential to Medium Residential; a Zone Change from RD2-1 to R3-1; Site Plan review to allow the construction of 127 dwelling units; and a request for a waiver of development standards not on the menu of Density Bonus incentives, to allow for an 11 foot increase in height to 56 feet in lieu of 45 feet. The project will set aside 9 units for Very Low Income residents. The property is currently occupied by an 18,157-square-foot, 2-story tall medical office building, a small accessory structure, which will be demolished, and surface parking lot. 16,866 cubic yards of soil will be exported from the site, which will require a Haul Route.

#### NAME AND ADDRESS OF APPLICANT IF OTHER THAN CITY AGENCY

Abraham Shofet JMDB Holdings 280 S. Beverly Dr. #312 Beverly Hills, CA 90212

#### FINDING:

The City Planning Department of the City of Los Angeles has Proposed that a mitigated negative declaration be adopted for this project because the mitigation measure(s) outlined on the attached page(s) will reduce any potential significant adverse effects to a level of insignificance

#### (CONTINUED ON PAGE 2)

#### SEE ATTACHED SHEET(S) FOR ANY MITIGATION MEASURES IMPOSED.

Any written comments received during the public review period are attached together with the response of the Lead City Agency. The project decision-make may adopt the mitigated negative declariation, amend it, or require preparation of an EIR. Any changes made should be supported by substantial evidence in the record and appropriate findings made.

#### THE INITIAL STUDY PREPARED FOR THIS PROJECT IS ATTACHED.

NAME OF PERSON PREPARING TH	IS FORM	TITLE	TELEPHONE NUMBER
ALAN COMO		City Planning Associate	(213) 473-9985
ADDRESS	SIGNATURE (Official)	DA	TE
200 N. SPRING STREET, 7th FLOOR LOS ANGELES, CA. 90012	Deblie	Lawrence 1	MAY 25, 2016

#### IV-70. Tree Removal (Non-Protected Trees)

- Environmental impacts from project implementation may result due to the loss of significant trees on the site. However, the potential impacts will be mitigated to a less than significant level by the following measures:
- Prior to the issuance of any permit, a plot plan shall be prepared indicating the location, size, type, and general
  condition of all existing trees on the site and within the adjacent public right(s)-of-way.
- All significant (8-inch or greater trunk diameter, or cumulative trunk diameter if multi-trunked, as measured 54 inches above the ground) non-protected trees on the site proposed for removal shall be replaced at a 1:1 ratio with a minimum 24-inch box tree. Net, new trees, located within the parkway of the adjacent public right(s)-of-way, may be counted toward replacement tree requirements.
- Removal or planting of any tree in the public right-of-way requires approval of the Board of Public Works. Contact Urban Forestry Division at: 213-847-3077. All trees in the public right-of-way shall be provided per the current standards of the Urban Forestry Division, Bureau of Street Services, Department of Public Works.

#### XVI-30. Transportation (Haul Route)

- - The developer shall install appropriate traffic signs around the site to ensure pedestrian and vehicle safety.
- The applicant shall be limited to no more than two trucks at any given time within the site's staging area.
- There shall be no staging of hauling trucks on any streets adjacent to the project, unless specifically approved as a condition of an approved haul route.
- No hauling shall be done before 9 a.m. or after 3 p.m.
- Trucks shall be spaced so as to discourage a convoy effect.
- On substandard hillside streets, only one hauling truck shall be allowed on the street at any time.
- A minimum of two flag persons are required. One flag person is required at the entrance to the project site and one flag person at the next intersection along the haul route.
- Truck crossing signs are required within 300 feet of the exit of the project site in each direction.
- The owner or contractor shall keep the construction area sufficiently dampened to control dust caused by grading and hauling, and at all times shall provide reasonable control of dust caused by wind.
- Loads shall be secured by trimming and watering or may be covered to prevent the spilling or blowing of the earth material.
- Trucks and loads are to be cleaned at the export site to prevent blowing dirt and spilling of loose earth.
- No person shall perform grading within areas designated "hillside" unless a copy of the permit is in the possession
  of a responsible person and available at the site for display upon request.
- A log documenting the dates of hauling and the number of trips (i.e. trucks) per day shall be available on the job site at all times.
- The applicant shall identify a construction manager and provide a telephone number for any inquiries or complaints from residents regarding construction activities. The telephone number shall be posted at the site readily visible to any interested party during site preparation, grading and construction.

#### XVI-40. Safety Hazards

- Environmental impacts may result from project implementation due to hazards to safety from design features (e.g., sharp curves or dangerous intersections) or incompatible uses. However, the potential impacts can be mitigated to a less than significant level by the following measure:
- The developer shall install appropriate traffic signs around the site to ensure pedestrian, bicycle, and vehicle safety.
- The applicant shall submit a parking and driveway plan that incorporates design features that reduce accidents, to the Bureau of Engineering and the Department of Transportation for approval.

#### XVI-50. Inadequate Emergency Access

- Environmental impacts may result from project implementation due to inadequate emergency access. However, these impacts can be mitigated to a less than significant level by the following measure:
- The applicant shall submit a parking and driveway plan to the Bureau of Engineering and the Department of Transportation for approval that provides code-required emergency access.

#### XVI-60. Inadequate Emergency Access (Hillside Streets – Construction Activities)

•

- No parking shall be permitted on the street during Red Flag Days in compliance with the "Los Angeles Fire Department Red Flag No Parking" program.
- All demolition and construction materials shall be stored on-site and not within the public right-of-way during demolition, hauling, and construction operations.

## CITY OF LOS ANGELES

#### OFFICE OF THE CITY CLERK ROOM 395, CITY HALL LOS ANGELES, CALIFORNIA 90012 CALIFORNIA ENVIRONMENTAL QUALITY ACT

# INITIAL STUDY

## and CHECKLIST

(CEQA Guidelines Section 15063)

	(UEWA Guideline	s Section (5005)			
LEAD CITY AGENCY: City of Los Angeles		COUNCIL DISTRICT: CD 8 - MARQUEECE HARRIS-DAWSON		DATE:	
RESPONSIBLE AGENCIES: Department of City	Planning				
ENVIRONMENTAL CASE: ENV-2015-780-MND	RELATED CASE CPC-2015-779-0	E <b>S</b> : GPA-ZC-DB-SPR			
PREVIOUS ACTIONS CASE NO.: <ul> <li>Does have significant changes from previous actions.</li> <li>Does NOT have significant changes from previous actions</li> </ul>					
PROJECT DESCRIPTION: DEMOLITION OF EXISTING BUILDINGS AND C	ONSTRUCTION	OF A 4-STORY, 127 UNIT AP		F BUILDING.	
<b>ENV PROJECT DESCRIPTION:</b> The proposed project is the construction of a 117,515-square-foot 56-foot tall residential building with 127 units, 215 vehicle parking spaces in one level of at-grade parking and one level of subterranean parking, and 140 bicycle parking spaces. The project will also include approximately 22,277 square feet of open space. A project Design Feature is included preserve the view of the downtown Lo Angeles skyline from the top of the hillside, and mitigate impacts related to views from the hillside. This feature includes a roof top open space located approximately in the center of the building, and measuring 72 feet by 64 feet 9 inches. The project requests a General Plan Amendment from Low Medium II Residential to Medium Residential; a Zone Change from RD2-to R3-1; Site Plan review to allow the construction of 127 dwelling units; and a request for a waiver of development standards not on the menu of Density Bonus incentives, to allow for an 11 foot increase in height to 56 feet in lieu of 45 feet. The project will set aside units for Very Low Income residents. The property is currently occupied by an 18,157-square-foot, 2-story tall medical office building, a small accessory structure, which will be demolished, and surface parking lot. 16,866 cubic yards of soil will be exported from the site, which will require a Haul Route.					
<b>ENVIRONMENTAL SETTINGS:</b> The property consists of one parcel, approximate tall medical office building, a small accessory stru RD2-1 and is designated Low Medium II Residen located in a Very High Fire Hazard Severity Zone The property located to the north of the project, fr building. North of the church are mostly 2-story m zoned C2-1 and are improved with two-story com and improved with two-three story multi-family re- buildings which are elevated above the grade lev stories in height. Don Felipe Drive is a Hillside Collector Street and a different automobile parking garage.	acture, which will tial by the West A e. There are 9 nor ronting Don Felip nulti-family reside mercial buildings sidential buildings rel of Stocker Stre	be demolished, and surface pa Adams-Baldwin Hills-Leimert Co n-protected trees on site, all of v e Drive is zoned RD2-1 and imp ntial buildings. Properties to the s. Properties to the west, on top s. Properties to the south are 3 set. Most of the buildings in the	Irking lot. T ommunity which will t proved with e east, acro o of the hills to 4-story surroundir	The property is zoned Plan. The project site is be removed. h one story church oss Don Felipe Drive are side, are zoned RD1.5-1 multi-family residential ng area are two-three	
PROJECT LOCATION: 3831 STOCKER STREET					
COMMUNITY PLAN AREA: WEST ADAMS - BALDWIN HILLS - LEIMERT STATUS:		PLANNING COMMISSION: H LOS ANGELES	COUNCIL	ERMENT CONGRESS	

Does Conform to Plan

Does NOT Conform to Plan

EXISTING ZONING: RD2-1	MAX. DENSITY/INTENSITY ALLOWED BY ZONING: 1 D.U./2000 S.F. 3:1 F.A.R.		
GENERAL PLAN LAND USE: LOW MEDIUM II RESIDENTIAL	MAX. DENSITY/INTENSITY ALLOWED BY PLAN DESIGNATION: 1 D.U./1500 S.F. 3:1 F.A.R.	LA River Adjacent:	
	PROPOSED PROJECT DENSITY: 1 D.U./800 S.F. 1.46:1	-	

### Determination (To Be Completed By Lead Agency)

On the basis of this initial evaluation:

I find that the proposed project COULD NOT have a significant effect on the environment, and a NEGATIVE DECLARATION will be prepared. I find that although the proposed project could have a significant effect on the environment, there will not be a significant effect in this case because revisions on the project have been made by or agreed to by the project proponent, A MITIGATED NEGATIVE DECLARATION will be prepared. I find the proposed project MAY have a significant effect on the environment, and an ENVIRONMENTAL IMPACT **REPORT** is required. I find the proposed project MAY have a "potentially significant impact" or "potentially significant unless mitigated" П impact on the environment, but at least one effect 1) has been adequately analyzed in an earlier document pursuant to applicable legal standards, and 2) has been addressed by mitigation measures based on earlier analysis as described on attached sheets. An ENVIRONMENTAL IMPACT REPORT is required, but it must analyze only the effects that remain to be addressed. I find that although the proposed project could have a significant effect on the environment, because all potentially significant effects (a) have been analyzed adequately in an earlier EIR or NEGATIVE DECLARATION pursuant to applicable standards, and (b) have been avoided or mitigated pursuant to that earlier EIR or NEGATIVE DECLARATION, including revisions or mitigation measures that are imposed upon the proposed project, nothing further is required. **City Planning Associate** (213) 473-9985 Signature Title Phone

#### **Evaluation Of Environmental Impacts:**

- 1. A brief explanation is required for all answers except "No Impact" answers that are adequately supported by the information sources a lead agency cites in the parentheses following each question. A "No Impact" answer is adequately supported if the referenced information sources show that the impact simply does not apply to projects like the one involved (e.g., the project falls outside a fault rupture zone). A "No Impact" answer should be explained where it is based on project-specific factors as well as general standards (e.g., the project will not expose sensitive receptors to pollutants based on a project-specific screening analysis).
- 2. All answers must take account of the whole action involved, including off-site as well as on-site, cumulative as well as project-level, indirect as well as direct, and construction as well as operational impacts.
- 3. Once the lead agency has determined that a particular physical impact may occur, then the checklist answers must indicate whether the impact is potentially significant, less that significant with mitigation, or less than significant. "Potentially Significant Impact" is appropriate if there is substantial evidence that an effect may be significant. If there are one or more "Potentially Significant Impact" entries when the determination is made, an EIR is required.
- 4. "Negative Declaration: Less Than Significant With Mitigation Incorporated" applies where the incorporation of a mitigation measure has reduced an effect from "Potentially Significant Impact" to "Less Than Significant Impact." The lead agency must describe the mitigation measures, and briefly explain how they reduce the effect to a less than significant level (mitigation measures from "Earlier Analyses," as described in (5) below, may be cross-referenced).
- 5. Earlier analyses may be used where, pursuant to the tiering, program EIR, or other CEQA process, an effect has been adequately analyzed in an earlier EIR, or negative declaration. Section 15063 (c)(3)(D). In this case, a brief discussion should identify the following:
  - a. Earlier Analysis Used. Identify and state where they are available for review.
  - b. Impacts Adequately Addressed. Identify which effects from the above checklist were within the scope of and adequately analyzed in an earlier document pursuant to applicable legal standards, and state whether such effects were addressed by mitigation measures based on the earlier analysis.
  - c. Mitigation Measures. For effects that are "Less than Significant with Mitigation Measures Incorporated," describe the mitigation measures which were incorporated or refined from the earlier document and the extent to which they address site-specific conditions for the project.

- 6. Lead agencies are encouraged to incorporate into the checklist references to information sources for potential impacts (e.g., general plans, zoning ordinances). Reference to a previously prepared or outside document should, where appropriate, include a reference to the page or pages where the statement is substantiated.
- 7. Supporting Information Sources: A sources list should be attached, and other sources used or individuals contacted should be cited in the discussion.
- 8. This is only a suggested form, and lead agencies are free to use different formats; however, lead agencies should normally address the questions from this checklist that are relevant to a project's environmental effects in whatever format is selected.
- 9. The explanation of each issue should identify:
  - a. The significance criteria or threshold, if any, used to evaluate each question; and
  - b. The mitigation measure identified, if any, to reduce the impact to less than significance.

## **Environmental Factors Potentially Affected:**

The environmental factors checked below would be potentially affected by this project, involving at least one impact that is a "Potentially Significant Impact" as indicated by the checklist on the following pages.

<ul> <li>□ AESTHETICS</li> <li>□ AGRICULTURE AND FOREST RESOURCES</li> <li>□ AIR QUALITY</li> <li>✓ BIOLOGICAL RESOURCES</li> <li>□ CULTURAL RESOURCES</li> <li>□ GEOLOGY AND SOILS</li> </ul>	<ul> <li>GREEN HOUSE GAS EMISSIONS</li> <li>HAZARDS AND HAZARDOUS MATERIALS</li> <li>HYDROLOGY AND WATER QUALITY</li> <li>LAND USE AND PLANNING</li> <li>MINERAL RESOURCES</li> <li>NOISE</li> </ul>	<ul> <li>POPULATION AND HOUSING</li> <li>PUBLIC SERVICES</li> <li>RECREATION</li> <li>TRANSPORTATION/TRAFFIC</li> <li>UTILITIES AND SERVICE SYSTEMS</li> <li>MANDATORY FINDINGS OF SIGNIFICANCE</li> </ul>					
INITIAL STUDY CHECKLIST (To be completed by the Lead City Agency)							

INITIAL STUDY CHECKLIST (To be completed)	by the Lead City Agency)
Background	
PROPONENT NAME:	PHONE NUMBER:
Abraham Shofet JMDB Holdings	(310) 288-4300
APPLICANT ADDRESS:	
280 S. Beverly Dr. #312 Beverly Hills, CA 90212	
AGENCY REQUIRING CHECKLIST:	DATE SUBMITTED:
Department of City Planning	02/24/2015
PROPOSAL NAME (if Applicable):	

(	Less than significant		
Potentially	with	Less than	No impact
significant	mitigation	significant	
impact	incorporated	impact	

	AESTHETICS			
a.	Have a substantial adverse effect on a scenic vista?		$\checkmark$	
b.	Substantially damage scenic resources, including, but not limited to, trees, rock outcroppings, and historic buildings within a state scenic highway?			1
c.	Substantially degrade the existing visual character or quality of the site and its surroundings?		~	
d.	Create a new source of substantial light or glare which would adversely affect day or nighttime views in the area?		~	
I	AGRICULTURE AND FOREST RESOURCES			1
1.	Convert Prime Farmland, Unique Farmland, or Farmland of Statewide Importance (Farmland), as shown on the maps prepared pursuant to the Farmland Mapping and Monitoring Program of the California Resources Agency, to nonagricultural use?			~
<b>D</b> .	Conflict with existing zoning for agricultural use, or a Williamson Act contract?			1
C.	Conflict with existing zoning for, or cause rezoning of, forest land (as defined in Public Resources Code section 12220(g)), timberland (as defined by Public Resources Code section 4526), or timberland zoned Timberland Production (as defined by Government Code section 51104(g))?			~
Ι.	Result in the loss of forest land or conversion of forest land to non-forest use?			1
	Involve other changes in the existing environment which, due to their location or nature, could result in conversion of Farmland, to non-agricultural use or conversion of forest land to non-forest use?			V
-	AIR QUALITY			1
	Conflict with or obstruct implementation of the applicable air quality plan?		$\checkmark$	
	Violate any air quality standard or contribute substantially to an existing or projected air quality violation?		V	
	Result in a cumulatively considerable net increase of any criteria pollutant for which the project region is non-attainment under an applicable federal or state ambient air quality standard (including releasing emissions which exceed quantitative thresholds for ozone precursors)?		~	
	Expose sensitive receptors to substantial pollutant concentrations?		V	
	Create objectionable odors affecting a substantial number of people?		V	
1.	BIOLOGICAL RESOURCES			1
	Have a substantial adverse effect, either directly or through habitat modifications, on any species identified as a candidate, sensitive, or special status species in local or regional plans, policies, or regulations, or by the California Department of Fish and Wildlife or U.S. Fish and Wildlife Service?	~		
	Have a substantial adverse effect on any riparian habitat or other sensitive natural community identified in local or regional plans, policies, regulations or by the California Department of Fish and Wildlife or U.S. Fish and Wildlife Service?			~
1	Have a substantial adverse effect on federally protected wetlands as defined by Section 404 of the Clean Water Act (including, but not limited to, marsh, vernal pool, coastal, etc.) through direct removal, filling, hydrological interruption, or other means?			~
f	Interfere substantially with the movement of any native resident or migratory fish or wildlife species or with established native resident or migratory wildlife corridors, or impede the use of native wildlife nursery sites?			~
5	Conflict with any local policies or ordinances protecting biological resources, such as a tree preservation policy or ordinance?			$\checkmark$
0	Conflict with the provisions of an adopted Habitat Conservation Plan, Natural Community Conservation Plan, or other approved local, regional, or state nabitat conservation plan?			$\checkmark$

Potentially	Less than significant with	Less than	
significant	mitigation	significant	No impact
impact	incorporated	impact	

a.	Cause a substantial adverse change in the significance of a historical resource as defined in § 15064.5?		$\checkmark$
b.	Cause a substantial adverse change in the significance of an archaeological resource pursuant to § 15064.5?	✓	
с.	Directly or indirectly destroy a unique paleontological resource or site or unique geologic feature?	×	
d.	Disturb any human remains, including those interred outside of formal cemeteries?	✓	
VI.	GEOLOGY AND SOILS		
a.	Expose people or structures to potential substantial adverse effects, including the risk of loss, injury, or death involving: Rupture of a known earthquake fault, as delineated on the most recent Alquist-Priolo Earthquake Fault Zoning Map issued by the State Geologist for the area or based on other substantial evidence of a known fault? Refer to Division of Mines and Geology Special Publication 42.		~
b.	Expose people or structures to potential substantial adverse effects, including the risk of loss, injury, or death involving: Strong seismic ground shaking?	✓	
c.	Expose people or structures to potential substantial adverse effects, including the risk of loss, injury, or death involving: Seismic-related ground failure, including liquefaction?		~
d.	Expose people or structures to potential substantial adverse effects, including the risk of loss, injury, or death involving: Landslides?		~
e.	Result in substantial soil erosion or the loss of topsoil?	$\checkmark$	
f.	Be located on a geologic unit or soil that is unstable, or that would become unstable as a result of the project, and potentially result in on- or off-site landslide, lateral spreading, subsidence, liquefaction or collapse?	~	
g.	Be located on expansive soil, as defined in Table 18-1-B of the Uniform Building Code (1994), creating substantial risks to life or property?	~	
h.	Have soils incapable of adequately supporting the use of septic tanks or alternative waste water disposal systems where sewers are not available for the disposal of waste water?		
VI	. GREEN HOUSE GAS EMISSIONS		
a.	Generate greenhouse gas emissions, either directly or indirectly, that may have a significant impact on the environment?	×	
b.	Conflict with an applicable plan, policy or regulation adopted for the purpose of reducing the emissions of greenhouse gases?	V	
	II. HAZARDS AND HAZARDOUS MATERIALS	-	
	Create a significant hazard to the public or the environment through the routine transport, use, or disposal of hazardous materials?	~	
b.	Create a significant hazard to the public or the environment through reasonably foreseeable upset and accident conditions involving the release of hazardous materials into the environment?	~	
c.	Emit hazardous emissions or handle hazardous or acutely hazardous materials, substances, or waste within one-quarter mile of an existing or proposed school?	~	
d.	Be located on a site which is included on a list of hazardous materials sites compiled pursuant to Government Code Section 65962.5 and, as a result, would it create a significant hazard to the public or the environment?		~
	For a project located within an airport land use plan or, where such a plan has not been adopted, within two miles of a public airport or public use airport, would the project result in a safety hazard for people residing or working in the project area?		~
f.	For a project within the vicinity of a private airstrip, would the project result in a safety hazard for people residing or working in the project area?		<ul> <li>✓</li> </ul>
g.	Impair implementation of or physically interfere with an adopted emergency response plan or emergency evacuation plan?		<ul> <li>✓</li> </ul>

		Potentially significant impact	Less than significant with mitigation incorporated	Less than significant impact	No impact
h	Expose people or structures to a significant risk of loss, injury or death involving wildland fires, including where wildlands are adjacent to urbanized areas or where residences are intermixed with wildlands?			~	
IX	. HYDROLOGY AND WATER QUALITY				
a.		1	1	$\checkmark$	
b.	Substantially deplete groundwater supplies or interfere substantially with groundwater recharge such that there would be a net deficit in aquifer volume or a lowering of the local groundwater table level (e.g., the production rate of preexisting nearby wells would drop to a level which would not support existing land uses or planned uses for which permits have been granted)?			•	~
c.	Substantially alter the existing drainage pattern of the site or area, including through the alteration of the course of a stream or river, in a manner which would result in substantial erosion or siltation on- or off-site?			~	
d.	Substantially alter the existing drainage pattern of the site or area, including through the alteration of the course of a stream or river, or substantially increase the rate or amount of surface runoff in a manner which would result in flooding on- or off-site?			~	
e.	Create or contribute runoff water which would exceed the capacity of existing or planned stormwater drainage systems or provide substantial additional sources of polluted runoff?			~	
f.	Otherwise substantially degrade water quality?				~
g.	Place housing within a 100-year flood hazard area as mapped on a federal Flood Hazard Boundary or Flood Insurance Rate Map or other flood hazard delineation map?				1
h.	Place within a 100-year flood hazard area structures which would impede or redirect flood flows?				$\checkmark$
i.	Expose people or structures to a significant risk of loss, injury or death involving flooding, including flooding as a result of the failure of a levee or dam?				$\checkmark$
j.	Inundation by seiche, tsunami, or mudflow?				$\checkmark$
Х.	LAND USE AND PLANNING			I.	
a.	Physically divide an established community?				V
b.	Conflict with any applicable land use plan, policy, or regulation of an agency with jurisdiction over the project (including, but not limited to the general plan, specific plan, local coastal program, or zoning ordinance) adopted for the purpose of avoiding or mitigating an environmental effect?			~	
	Conflict with any applicable habitat conservation plan or natural community conservation plan?				✓
-	MINERAL RESOURCES				
	Result in the loss of availability of a known mineral resource that would be of value to the region and the residents of the state?				<b>V</b>
	Result in the loss of availability of a locally important mineral resource recovery site delineated on a local general plan, specific plan or other land use plan?				~
_	NOISE			1	
	Exposure of persons to or generation of noise levels in excess of standards established in the local general plan or noise ordinance, or applicable standards of other agencies?			~	
	Exposure of persons to or generation of excessive groundborne vibration or groundborne noise levels?			~	
	A substantial permanent increase in ambient noise levels in the project vicinity above levels existing without the project?			~	
d.	A substantial temporary or periodic increase in ambient noise levels in the project vicinity above levels existing without the project?			~	

		Potentially significant impact	Less than significant with mitigation incorporated	Less than significant impact	No impact
e.	For a project located within an airport land use plan or, where such a plan has not been adopted, within two miles of a public airport or public use airport, would the project expose people residing or working in the project area to excessive noise levels?				~
f.	For a project within the vicinity of a private airstrip, would the project expose people residing or working in the project area to excessive noise levels?				$\checkmark$
XII	I. POPULATION AND HOUSING		1	1	1
a.	Induce substantial population growth in an area, either directly (for example, by proposing new homes and businesses) or indirectly (for example, through extension of roads or other infrastructure)?			~	
b.	Displace substantial numbers of existing housing, necessitating the construction of replacement housing elsewhere?				~
c.	Displace substantial numbers of people, necessitating the construction of replacement housing elsewhere?				$\checkmark$
XIN	V. PUBLIC SERVICES				
а.	Would the project result in substantial adverse physical impacts associated with the provision of new or physically altered governmental facilities, need for new or physically altered governmental facilities, the construction of which could cause significant environmental impacts, in order to maintain acceptable service ratios, response times or other performance objectives for any of the public services: Fire protection?			~	
b.	Would the project result in substantial adverse physical impacts associated with the provision of new or physically altered governmental facilities, need for new or physically altered governmental facilities, the construction of which could cause significant environmental impacts, in order to maintain acceptable service ratios, response times or other performance objectives for any of the public services: Police protection?			~	
c.	Would the project result in substantial adverse physical impacts associated with the provision of new or physically altered governmental facilities, need for new or physically altered governmental facilities, the construction of which could cause significant environmental impacts, in order to maintain acceptable service ratios, response times or other performance objectives for any of the public services: Schools?			~	
d.	Would the project result in substantial adverse physical impacts associated with the provision of new or physically altered governmental facilities, need for new or physically altered governmental facilities, the construction of which could cause significant environmental impacts, in order to maintain acceptable service ratios, response times or other performance objectives for any of the public services: Parks?			~	
e.	Would the project result in substantial adverse physical impacts associated with the provision of new or physically altered governmental facilities, need for new or physically altered governmental facilities, the construction of which could cause significant environmental impacts, in order to maintain acceptable service ratios, response times or other performance objectives for any of the public services: Other public facilities?			~	
X	V. RECREATION			-	
a.	Would the project increase the use of existing neighborhood and regional parks or other recreational facilities such that substantial physical deterioration of the facility would occur or be accelerated?			~	
b.	Does the project include recreational facilities or require the construction or expansion of recreational facilities which might have an adverse physical effect on the environment?				
_	VI. TRANSPORTATION/TRAFFIC				
a.	Conflict with an applicable plan, ordinance or policy establishing measures of effectiveness for the performance of the circulation system, taking into account all modes of transportation including mass transit and non-motorized travel and relevant components of the circulation system, including but not limited to intersections, streets, highways and freeways, pedestrian and bicycle paths, and mass transit?				

		Potentially significant impact	Less than significant with mitigation incorporated	Less than significant impact	No impact
b.	Conflict with an applicable congestion management program, including, but not limited to level of service standards and travel demand measures, or other standards established by the county congestion management agency for designated roads or highways?			~	
c.	Result in a change in air traffic patterns, including either an increase in traffic levels or a change in location that results in substantial safety risks?				~
d.	Substantially increase hazards due to a design feature (e.g., sharp curves or dangerous intersections) or incompatible uses (e.g., farm equipment)?		~		
e.	Result in inadequate emergency access?				$\checkmark$
f.	Conflict with adopted policies, plans, or programs regarding public transit, bicycle, or pedestrian facilities, or otherwise decrease the performance or safety of such facilities supporting alternative transportation (e.g., bus turnouts, bicycle racks)?				~
X۱	/II. UTILITIES AND SERVICE SYSTEMS		11		
	Exceed wastewater treatment requirements of the applicable Regional Water Quality Control Board?			~	
	Require or result in the construction of new water or wastewater treatment facilities or expansion of existing facilities, the construction of which could cause significant environmental effects?			~	
	Require or result in the construction of new storm water drainage facilities or expansion of existing facilities, the construction of which could cause significant environmental effects?			~	
d.	Have sufficient water supplies available to serve the project from existing entitlements and resources, or are new or expanded entitlements needed?			~	
e.	Result in a determination by the wastewater treatment provider which serves or may serve the project that it has adequate capacity to serve the project's projected demand in addition to the provider's existing commitments?			~	
f.	Be served by a landfill with sufficient permitted capacity to accommodate the project's solid waste disposal needs?			~	
g.	Comply with federal, state, and local statutes and regulations related to solid waste?			~	
	III. MANDATORY FINDINGS OF SIGNIFICANCE		1990		
	Does the project have the potential to degrade the quality of the environment, substantially reduce the habitat of a fish or wildlife species, cause a fish or wildlife population to drop below self-sustaining levels, threaten to eliminate a plant or animal community, reduce the number or restrict the range of a rare or endangered plant or animal or eliminate important examples of the major periods of California history or prehistory?			~	
	Does the project have impacts that are individually limited, but cumulatively considerable? ("Cumulatively considerable" means that the incremental effects of a project are considerable when viewed in connection with the effects of past projects, the effects of other current projects, and the effects of probable future projects)?			~	
c.	Does the project have environmental effects which will cause substantial adverse effects on human beings, either directly or indirectly?			$\checkmark$	

Note: Authority cited: Sections 21083, 21083.05, Public Resources Code. Reference: Section 65088.4, Gov. Code; Sections 21080, 21083.05, 21095, Pub. Resources Code; *Eureka Citizens for Responsible Govt. v. City of Eureka* (2007) 147 Cal.App.4th 357; *Protect the Historic Amador Waterways v. Amador Water Agency* (2004) 116 Cal.App.4th at 1109; *San Franciscans Upholding the Downtown Plan v. City and County of San Francisco* (2002) 102 Cal.App.4th 656.

#### DISCUSSION OF THE ENVIRONMENTAL EVALUATION (Attach additional sheets if necessary)

The Environmental Impact Assessment includes the use of official City of Los Angeles and other government source reference materials related to various environmental impact categories (e.g., Hydrology, Air Quality, Biology, Cultural Resources, etc.). The State of California, Department of Conservation, Division of Mines and Geology - Seismic Hazard Maps and reports, are used to identify potential future significant seismic events; including probable magnitudes, liquefaction, and landslide hazards. Based on applicant information provided in the Master Land Use Application and Environmental Assessment Form, impact evaluations were based on stated facts contained therein, including but not limited to, reference materials indicated above, field investigation of the project site, and any other reliable reference materials known at the time.

Project specific impacts were evaluated based on all relevant facts indicated in the Environmental Assessment Form and expressed through the applicant's project description and supportive materials. Both the Initial Study Checklist and Checklist Explanations, in conjunction with the City of Los Angeles's Adopted Thresholds Guide and CEQA Guidelines, were used to reach reasonable conclusions on environmental impacts as mandated under the California Environmental Quality Act (CEQA).

The project as identified in the project description may cause potentially significant impacts on the environment without mitigation. Therefore, this environmental analysis concludes that a Mitigated Negative Declaration shall be issued to avoid and mitigate all potential adverse impacts on the environment by the imposition of mitigation measures and/or conditions contained and expressed in this document; the environmental case file known as **ENV-2015-780-MND** and the associated case(s),

**CPC-2015-779-GPA-ZC-DB-SPR**. Finally, based on the fact that these impacts can be feasibly mitigated to less than significant, and based on the findings and thresholds for Mandatory Findings of Significance as described in the California Environmental Quality Act, section 15065, the overall project impact(s) on the environment (after mitigation) <u>will not:</u>

- Substantially degrade environmental quality.
- Substantially reduce fish or wildlife habitat.
- Cause a fish or wildlife habitat to drop below self sustaining levels.
- Threaten to eliminate a plant or animal community.
- Reduce number, or restrict range of a rare, threatened, or endangered species.
- Eliminate important examples of major periods of California history or prehistory.
- Achieve short-term goals to the disadvantage of long-term goals.
- Result in environmental effects that are individually limited but cumulatively considerable.
- Result in environmental effects that will cause substantial adverse effects on human beings.

#### ADDITIONAL INFORMATION:

All supporting documents and references are contained in the Environmental Case File referenced above and may be viewed in the EIR Unit, Room 763, City Hall.

For City information, addresses and phone numbers: visit the City's website at http://www.lacity.org; City Planning - and Zoning Information Mapping Automated System (ZIMAS) cityplanning.lacity.org/ or EIR Unit, City Hall, 200 N Spring Street, Room 763. Seismic Hazard Maps - http://gmw.consrv.ca.gov/shmp/

Engineering/Infrastructure/Topographic Maps/Parcel Information - http://boemaps.eng.ci.la.ca.us/index01.htm or City's main website under the heading "Navigate LA".

PREPARED BY:	TITLE:	TELEPHONE NO.:	DATE:
ALAN COMO	City Planning Associate	(213) 473-9985	05/02/2016

Impact? Explanation Measures		C	Mitigation
	Impact?	Explanation	Measures

## APPENDIX A: ENVIRONMENTAL IMPACTS EXPLANATION TABLE

1.4	I. AESTHETICS			
-				
a.	LESS THAN SIGNIFICANT IMPACT	A significant impact would occur if the		
		proposed project would have a substantial		
		adverse effect on a scenic vista. A scenic		
		vista refers to views of focal points or		
		panoramic views of broader geographic		
		areas that have visual interest. A focal		
		point view would consist of a view of a		
		notable object, building, or setting.		
		Diminishment of a scenic vista would		
		occur if the bulk or design of a building or		
		development contrasts enough with a		
		visually interesting view, so that the		
		quality of the view is permanently		
		affected. The project site is located in the		
	1	southwestern portion of the West		
		Adams-Baldwin Hills-Leimert Community		
		Plan near Baldwin Hills, approximately		
		five and a half miles west of downtown		
		Los Angeles. The immediate vicinity has		
		a pattern of low to low-medium density		
		residential uses, with commercial uses to		
		the east. The project site is at the base of		
		a hillside and is bordered by two		
		designated Hillside Streets: Don Felipe		
		and Don Tomaso. From the top of the		
		hillside on Don Tomaso, the skyline of		
		downtown Los Angeles is visible, and the		
		project would potentially have a		
		substantial adverse impact of a scenic		
		vista; however the upper story steps		
		down approximately 10 feet for a length of		
		approximately 70 feet, to preserve		
		panoramic views of downtown. The		
		articulation of the roof line created by this		
		open space is intended to preserve views		
		of the Los Angeles skyline visible from		
		Don Tomaso Drive and therefore, impacts		
		related to scenic vistas are less than		
		significant.		
b.	NO IMPACT	A significant impact would occur if the		
		proposed project would substantially		
		damage scenic resources within a State		
		Scenic Highway. The City of Los Angeles'		
1		General Plan Mobility Element (Citywide		
		General Plan Circulation System Maps)		
		indicates that no City-designated scenic		
		highways are located near the project		
		site. Therefore, no impacts related to		
		scenic highways would occur.		

Impact?	Explanation	Mitigation Measures
LESS THAN SIGNIFICANT IMPACT	A significant impact would occur if the proposed project would substantially degrade the existing visual character or quality of the project site and its surroundings. Significant impacts to the visual character of a site and its surroundings are generally based on the removal of features with aesthetic value, the introduction of contrasting urban features into a local area, and the degree to which the elements of the proposed project detract from the visual character of an area. The City of Los Angeles CEQA Thresholds Guide explains that "Projects that detract from the existing aesthetic quality of an area may include, but are not limited to, major contrasts in building height and bulk (e.g., buildings "too big" for a street) introduction of high rise structures in low density areas, etc." The project area is developed with mostly residential land uses containing 2 to 3-story buildings. Immediately west (on top of the hillside) and south (across Stocker Street) of the project is for a 56-foot-tall building containing 127 residential units and would include landscaping and street trees along Stocker Street and Don Felipe Drive. The site is located in an area of the West Adams-Baldwin Hills-Leimert Community Plan that is in between lower scale regional commercial development. As such, the proposed project would serve as a transition between the two development patterns and the building would not be substantially out of scale with surrounding development. Senate Bill (SB) 743 made changes to the	Mitigation Measures
	California Environmental Quality Act	
	Martin Luther King Jr. Boulevard. Therefore, since the project is within the transit priority area as defined by SB 743, aesthetic impacts are considered to be	

		Mitigation
Impact?	Explanation	Measures

1	1	less than significant.	l l
d.	LESS THAN SIGNIFICANT IMPACT	less than significant. A significant impact would occur if light and glare substantially altered the character of off-site areas surrounding the site or interfered with the performance of an off-site activity. Light impacts are typically associated with the use of artificial light during the evening and night-time hours. Glare may be a daytime occurrence caused by the reflection of sunlight or artificial light from highly polished surfaces, such as window glass and reflective cladding materials, and may interfere with the safe operation of a motor vehicle on adjacent streets. Daytime glare is common in urban areas and is typically associated with mid- to high-rise buildings with exterior façades largely or entirely comprised of highly reflective glass or mirror-like materials. Nighttime glare is primarily associated with bright point-source lighting that contrasts with existing low ambient light conditions.Due to the urbanized nature of the area, a moderate level of ambient nighttime light already exists. Nighttime lighting sources include street lights, vehicle headlights, and interior and exterior building illumination. The proposed project would include nighttime security lighting primarily along the perimeter of the project site. However, the security lighting primarily along the perimeter of the project site. However, the security lighting not substantially change existing ambient nighttime lighting conditions. The proposed project does not include any elements or features that would create substantial new sources of glare. Therefore, light and glare impacts would be less than significant.	
I. A	GRICULTURE AND FOREST RESOL	IRCES	
a.	NO IMPACT	A significant impact would occur if the proposed project would convert valued farmland to non-agricultural uses. The project site is developed with a medical office building, and no Farmland, agricultural uses, or related operations are present within the project site or surrounding area. Due to its urban setting, the project site and surrounding area are not included in the Farmland Mapping and Monitoring Program of the California Resources Agency. Therefore, the proposed project would not convert any Prime Farmland, Unique Farmland, or Farmland of Statewide Importance to	

Impact?	Explanation	Mitigation Measures
	non-agricultural use, and no impact would occur.	
b. NO IMPACT	A significant impact would occur if the proposed project conflicted with existing agricultural zoning or agricultural parcels enrolled under the Williamson Act. The project site is not zoned for agricultural use or under a Williamson Contract. The project site is currently zoned RD2-1. As the project site and surrounding area do not contain farmland of any type, the proposed project would not conflict with a Williamson Contract, therefore, no impacts would occur.	
c. NO IMPACT	A significant impact would occur if the proposed project conflicted with existing zoning for, or caused rezoning of forest land or timberland, or result in the loss of forest land or in the conversion of forest land to non-forest use. The project site and the surrounding area are not zoned for forest land or timberland. As identified above, the project site is currently zoned RD2-1. Accordingly, the proposed project would not conflict with forest land or timberland zoning or result in the loss of forest land or conversion of forest land to non-forest use. Therefore, no impact would occur.	
d. NO IMPACT	A significant impact would occur if the proposed project conflicted with existing zoning or caused rezoning of forest land or timberland, or result in the loss of forest land or in the conversion of forest land to non-forest use. The project site and the surrounding area are not zoned for forest land or timberland. As identified above, the project site is currently zoned RD2-1. Accordingly, the proposed project would not conflict with forest land or timberland zoning or result in the loss of forest land or conversion of forest land to non-forest use. Therefore, no impact would occur.	
e. NO IMPACT	A significant impact would occur if the proposed project caused the conversion of farmland to non-agricultural use. The project site does not contain farmland, forestland, or timberland. Therefore, no impacts would occur.	
III. AIR QUALITY		

	C	Mitigation
Impact?	Explanation	Measures

		•
a. LESS THAN SIGNIFICANT IMPAC	District (SCAQMD) is the agency primarily responsible for comprehensive air pollution control in the South Coast Air Basin and reducing emissions from area and point stationary, mobile, and indirect sources. SCAQMD prepared the 2012 Air Quality Management Plan (AQMP) to meet federal and state ambient air quality standards. A significant air quality impact may occur if a project is inconsistent with the AQMP or would in some way represent a substantial hindrance to employing the policies or obtaining the goals of that plan. The proposed project is not expected to conflict with or obstruct the implementation of the AQMP and SCAQMD rules. The proposed project is also subject to the City's Green Building Program Ordinance (Ord. No. 179,890), which was adopted to reduce the use of natural resources, create healthier living environments, and minimize the negative impacts of development on local, regional and global ecosystems. Therefore, impacts would be less than significant.	
	for ROG. An air quality analysis was	
	prepared by Terry A. Hayes Associates	
	(attached) which shows that the proposed	
	project would have less than significant	
1	impacts related to air quality standards.	
I		

	Impact?	Explanation	Mitigation Measures
c.	LESS THAN SIGNIFICANT IMPACT	The project will produce fugitive dust and mobile source emissions as a result of construction activity. The proposed project and the entire Los Angeles metropolitan area are located within the South Coast Air Basin, which is characterized by relatively poor air quality. The Basin is currently classified as a federal and State non-attainment area for Ozone (O3), Respirable Particulate Matter (PM10 and PM2.5), and lead (Pb) and a federal attainment/maintenance area for Carbon Monoxide (CO). It is classified as a State attainment area for CO, and it currently meets the federal and State standards for Nitrogen Dioxide (NO2), Sulfur Oxides (SOX), and lead (Pb). Because the Basin is designated as a State and/or federal nonattainment air basin for O3, PM10, PM2.5, and NO2, there is an on-going regional cumulative impact associated with these pollutants. However, an individual project can emit these pollutants without significantly contributing to this cumulative impact depending on the magnitude of emissions. This magnitude is determined by the project-level significance thresholds established by the SCAQMD. The project would be subject to regulatory compliance measures, which reduce the impacts of operational and construction regional emissions. A project of this size (127 units) would not likely exceed the project-level SCAQMD localized significance thresholds for criteria air pollutants and the impact would be less than significant.	
d.	LESS THAN SIGNIFICANT IMPACT	Based on the City of Los Angeles CEQA Thresholds Guide, a significant impact may occur if a project were to generate pollutant concentrations to a degree that would significantly affect sensitive receptors. The SCAQMD identifies the following as sensitive receptors: long-term health care facilities, rehabilitation centers, convalescent centers, retirement homes, residences, schools, playgrounds, child care centers, and athletic facilities. The project site is surrounded by other multiple family residences, commercial uses to the east, and a church to the north. However, construction-related maximum daily localized construction emissions would not exceed the SCAQMD thresholds for Respirable Particulate Matter (PM10 and PM2.5),	

Impact?	Explanation	Mitigation Measures
	Carbon Monoxide (CO), and Nitrogen Oxides (NOx). The site is located in SCAQMD Sensitive Receptor Area (SRA) No. 3, is located on a site that is less than 1 acre, and the project is below the thresholds for construction and operation emissions in pounds per day as a function of receptor distance (25 meters) from the project site boundary. The proposed project would not expose sensitive receptors to substantial pollutant concentrations, particularly localized criteria pollutant emissions, during construction. The California Air Resources Board (CARB) has published guidance for locating new sensitive receptors (e.g., residences) away from nearby sources of air pollution. Relevant recommendations include avoiding siting new sensitive land uses within 500 feet of a freeway or 300 feet of a large gas station (defined as a facility with a throughput of 3.6 million gallons per year or greater). The location of the proposed project would be consistent with the CARB recommendations for locating new sensitive receptors. Therefore, the proposed project would result in a less	
e. LESS THAN SIGNIFICANT IMPACT	than significant impact. Potential sources that may emit odors during construction activities include equipment exhaust and architectural coatings. Odors from these sources would be localized and generally confined to the immediate area surrounding the project site. The proposed project would utilize typical construction techniques, and the odors would be typical of most construction sites and temporary in nature. Construction of the proposed project would not cause an odor nuisance. According to the SCAQMD CEQA Air Quality Handbook, land uses and industrial operations that are associated with odor complaints include agricultural uses, wastewater treatment plants, food processing plants, chemical plants, composting, refineries, landfills, dairies and fiberglass molding. The proposed land uses would not result in activities that create objectionable odors. Therefore, the proposed project would result in a less than significant impact related to objectionable odors.	

	Impact?	Explanation	Mitigation Measures
	inipaoti i		
a.	LESS THAN SIGNIFICANT WITH MITIGATION INCORPORATED	A project would have a significant biological impact through the loss or destruction of individuals of a species or through the degradation of sensitive habitat. The project site is located in a highly urbanized area in the West Adams-Baldwin Hills-Leimert Community Plan Area. There are 9 non-protected trees on site, all of which will be removed for the project. Environmental impacts from project implementation may result due to the loss of significant trees on the site. However, the potential impacts will be mitigated to a less than significant level with the implementation of the referenced mitigation measure. Nesting birds are protected under the Federal Migratory Bird Treaty Act (MBTA) (Title 33, United States Code, Section 703 et seq., see also Title 50, Code of Federal Regulation, Part 10) and Section 3503 of the California Department of Fish and Wildlife Code. The project will implement the referenced mitigation measure and be subject to regulatory compliance measures, which will reduce the impacts to a less than significant level.	IV-70
b.	NO IMPACT	A significant impact would occur if any riparian habitat or natural community would be lost or destroyed as a result of urban development. The project site does not contain any riparian habitat and does not contain any streams or water courses necessary to support riparian habitat. Therefore, the proposed project would not have any effect on riparian habitat or other sensitive natural community identified in local or regional plans, policies, regulations or by the California Department of Fish and Wildlife (CDFW) or the United States Fish and Wildlife Services (USFWS), and no impacts would occur.	
c.	NO IMPACT	A significant impact would occur if federally protected wetlands would be modified or removed by a project. The project site does not contain any federally protected wetlands, wetland resources, or other waters of the United States as defined by Section 404 of the Clean Water Act. The project site is located in a highly urbanized area and developed/previously developed with residential, office, and commercial uses.	

	Impact?	Explanation	Mitigation Measures
		Therefore, the proposed project would not have any effect on federally protected wetlands as defined by Section 404 of the Clean Water Act (including, but not limited to, marsh, vernal pool, coastal, etc.) through direct removal, filling, hydrological interruption, or other means, and no impacts would occur.	
d.	NO IMPACT	A significant impact would occur if the proposed project would interfere with, or remove access to, a migratory wildlife corridor or impede use of native wildlife nursery sites. Due to the highly urbanized nature of the project site and surrounding area, the lack of a major water body, and the limited number of trees, the project site does not support habitat for native resident or migratory species or contain native nurseries. Therefore, the proposed project would not interfere with wildlife movement or impede the use of native wildlife nursery sites, and no impact would occur.	
e.		A significant impact would occur if the proposed project would be inconsistent with local regulations pertaining to biological resources. The proposed project would not conflict with any policies or ordinances protecting biological resources, such as the City of Los Angeles Protected Tree Ordinance (No. 177,404). The project site does not contain locally-protected biological resources, such as oak trees, Southern California black walnut, western sycamore, and California bay trees. The proposed project would be required to comply with the provisions of the Migratory Bird Treaty Act (MBTA) and the California Fish and Game Code (CFGC). Both the MBTA and CFGC protects migratory birds that may use trees on or adjacent to the project site for nesting, and may be disturbed during construction of the proposed project. Therefore, the proposed project would not conflict with any local policies or ordinances protecting biological resources, such as tree preservation policy or ordinance (e.g., oak trees or California walnut woodlands), and no impacts would occur.	

Impact?	Explanation	Mitigation Measures
NO IMPACT	The project site and its vicinity are not part of any draft or adopted Habitat Conservation Plan, Natural Community Conservation Plan, or other approved local, regional or state habitat conservation plan. Therefore, the proposed project would not conflict with the provisions of any adopted conservation plan, and no impacts would occur.	
. CULTURAL RESOURCES		
a. NO IMPACT	A significant impact would occur if the proposed project would substantially alter the environmental context of, or remove identified historical resources. The project includes the demolition of a medical office building, constructed in 1954 that is not designated as a historic resource by local or state agencies, and the project site has not been determined to be eligible for listing in the National Register of Historic Places, California Register of Historical Resources, and the Los Angeles Historic-Cultural Monuments Register. In addition, the site was not found to be a potential historic resource based on the City's HistoricPlacesLA website, the City's new online information and management system created to inventory Los Angeles' significant historic resources. Therefore, there would be no impact to historic resources.	
b. LESS THAN SIGNIFICANT IMPACT	A significant impact would occur if a known or unknown archaeological resource would be removed, altered, or destroyed as a result of the proposed development. Section 15064.5 of the State CEQA Guidelines defines significant archaeological resources as resources that meet the criteria for historical resources or resources that constitute unique archaeological resources. A project-related significant impact could occur if a project would significantly affect archaeological resources that fall under either of these categories. If archaeological resources are discovered during excavation, grading, or construction activities, work shall cease in the area of the find until a qualified archaeologist has evaluated the find in accordance with federal, State, and local guidelines, including those set forth in California Public Resources Code Section 21083.2. Personnel of the proposed Modified Project shall not collect or move	

	Impact?	Explanation	Mitigation Measures
		any archaeological materials and associated materials. Construction activity may continue unimpeded on other portions of the Project site. The found deposits would be treated in accordance with federal, State, and local guidelines, including those set forth in California Public Resources Code Section 21083.2. Therefore, the impact would be less than significant.	
c.	LESS THAN SIGNIFICANT IMPACT	A significant impact would occur if excavation or construction activities associated with the proposed project would disturb paleontological or unique geological features. If paleontological resources are discovered during excavation, grading, or construction, the City of Los Angeles Department of Building and Safety shall be notified immediately, and all work shall cease in the area of the find until a qualified paleontologist evaluates the find. Construction activity may continue unimpeded on other portions of the Project site. The paleontologist shall determine the location, the time frame, and the extent to which any monitoring of earthmoving activities shall be required. The found deposits would be treated in accordance with federal, State, and local guidelines, including those set forth in California Public Resources Code Section 21083.2. Therefore, the impact would be less than significant.	
d.	LESS THAN SIGNIFICANT IMPACT	A significant impact would occur if previously interred human remains would be disturbed during excavation of the project site. Human remains could be encountered during excavation and grading activities associated with the proposed project. While no formal cemeteries, other places of human interment, or burial grounds or sites are known to occur within the project area, there is always a possibility that human remains can be encountered during construction. If human remains are encountered unexpectedly during construction demolition and/or grading activities, State Health and Safety Code Section 7050.5 requires that no further disturbance shall occur until the County Coroner has made the necessary findings as to origin and disposition pursuant to California Public Resources Code (PRC) Section 5097.98. If human remains of	

	Impact?	Explanation	Mitigation Measures
		Native American origin are discovered during project construction, compliance with state laws, which fall within the jurisdiction of the Native American Heritage Commission (NAHC) (Public Resource Code Section 5097), relating to the disposition of Native American burials will be adhered to. Therefore, the impact would be less than significant.	
VI. (	GEOLOGY AND SOILS		
а.	NO IMPACT	A significant impact would occur if the proposed project would cause personal injury or death or result in property damage as a result of a fault rupture occurring on the project site and if the project site is located within a State-designated Alquist-Priolo Zone or other designated fault zone. According to the California Department of Conservation Special Studies Zone Map, the project site is not located within an Alquist-Priolo Special Studies Zone or Fault Rupture Study Area. The proposed project would not expose people or structures to potential adverse effects resulting from the rupture of known earthquake faults. The Alquist-Priolo Earthquake Fault Zoning Act is intended to mitigate the hazard of surface fault rupture on structures for human occupancy. Therefore, no impacts would occur.	
b.	LESS THAN SIGNIFICANT IMPACT	A significant impact would occur if the proposed project would cause personal injury or death, or resulted in property damage as a result of seismic ground shaking. The entire Southern California region is susceptible to strong ground shaking from severe earthquakes. Seismic activities associated with a number of nearby faults (e.g., Hollywood, Raymond, Verdugo, Newport-Inglewood, Santa Monica, Sierra Madre, and San Andreas Faults), as well as blind thrust faults (e.g., Elysian Park, Puente Hills, and Compton). Consequently, development of the proposed project could expose people and structures to strong seismic ground shaking. However, the proposed project would be designed and constructed in accordance with State and local Building Codes to reduce the potential for exposure of people or structures to seismic risks to the maximum extent possible. The proposed project would be required to comply with	

	Impact?	Explanation	Mitigation Measures
	Impacts	Explanation	measures
		the California Department of Conservation, Division of Mines and Geology (CDMG) Special Publications 117, Guidelines for Evaluating and Mitigating Seismic Hazards in California 2008, which provides guidance for the evaluation and mitigation of earthquake-related hazards, and with the seismic safety requirements in the Uniform Building Code (UBC) and the LAMC. Compliance with such requirements would reduce seismic ground shaking impacts to the maximum extent practicable with current engineering practices. Therefore, impacts related to strong seismic ground shaking would be less than significant.	
C.	NO IMPACT	Based upon the criteria established in the City of Los Angeles CEQA Thresholds Guide, a significant impact may occur if a proposed project site is located within a liquefaction zone. Liquefaction is the loss of soil strength or stiffness due to a buildup of pore-water pressure during severe ground shaking. This site is not located in the California Department of Conservation's Seismic Hazard Zones Map, and the project site is not located within a liquefaction zone. Therefore, no impact related to seismic-related ground failure, including liquefaction, would occur.	
d.	NO IMPACT	A significant impact would occur if the proposed project would be implemented on a site that would be located in a hillside area with unstable geological conditions or soil types that would be susceptible to failure when saturated. According to the California Department of Conservation, Division of Mines and Geology, the Seismic Hazard Zones Map for this area shows the project site is not located within a landslide hazard zone. The project site sits at the base of a hill and the site has a slight slope, however the site is not in a landslide area. Therefore, the proposed project would not expose people or structures to potential effects resulting from landslides, and no impacts would occur.	
e.	LESS THAN SIGNIFICANT IMPACT	A significant impact would occur if construction activities or future uses would result in substantial soil erosion or loss of topsoil. Construction of the proposed project would result in ground surface disturbance during site clearance,	

•

Impact2	Explanation	Mitigation Measures
Impact?	Explanation	Inteasures
	excavation, and grading, which could create the potential for soil erosion to occur. In addition, excavation activities would be necessary to accommodate the proposed project, which would include one subterranean level of parking. Construction activities would be performed in accordance with the requirements of the Los Angeles Building Code and the Los Angeles Regional Water Quality Control Board (LARWQCBBC) through the City's Stormwater Management Division. In addition, the proposed project would be required to develop a Storm Water Pollution Prevention Plan (SWPPP). The SWPPP would require implementation of an erosion control plan to reduce the potential for wind or waterborne erosion during the construction process. In addition, all onsite grading and site preparation would comply with applicable provisions of Chapter IX, Division 70 of the LAMC, and conditions imposed by the City of Los Angeles Department of Building and Safety's Soils Report Approval Letter. Therefore, a less than significant impact would occur with	
LESS THAN SIGNIFICANT IMP	respect to erosion or loss of topsoil.	

	Impact?	Explanation	Mitigation Measures
		Explanation	incasules
		designed to assure safe construction and includes building foundation requirements appropriate to site conditions. With the implementation of the Building Code requirements and the Department of Building and Safety's Soils Report Approval Letter when issued, the potential for landslide lateral spreading, subsidence, liquefaction or collapse would be less than significant.	
g.	LESS THAN SIGNIFICANT IMPACT	A significant impact would occur if the proposed project would be built on expansive soils without proper site preparation or design features to provide adequate foundations for project buildings, thus, posing a hazard to life and property. Expansive soils have relatively high clay mineral and expand with the addition of water and shrink when dried, which can cause damage to overlying structures. Soils on the project site may have the potential to shrink and swell resulting from changes in the moisture content. However, the proposed project would be required to comply with the requirements of the UBC, LAMC, and other applicable building codes. Compliance with such requirements would reduce impacts related to expansive soils, and impacts would be less than significant.	
		A project would cause a significant impact if adequate wastewater disposal is not available. The project site is located in a highly urbanized area, where wastewater infrastructure is currently in place. The proposed project would connect to existing sewer lines that serve the project site and would not use septic tanks or alternative wastewater disposal systems. Therefore, no impact would occur.	
	GREEN HOUSE GAS EMISSIONS		
a.	LESS THAN SIGNIFICANT IMPACT	The City has adopted the LA Green Plan to provide a citywide plan for achieving the City's GHG emissions targets, for both existing and future generation of GHG emissions. In order to implement the goal of improving energy conservation and efficiency, the Los Angeles City Council has adopted multiple ordinances and updates to establish the current Los Angeles Green Building Code (LAGBC) (Ordinance No. 181,480). The LAGBC requires projects to achieve a 20 percent reduction in potable water use and wastewater generation. As the LAGBC	

Impact?	Explanation	Mitigation Measures
	· · · · · · · · · · · · · · · · · · ·	
	includes applicable provisions of the State's CALGreen Code, a new development project that can demonstrate it complies with the LAGBC is considered consistent with statewide GHG reduction goals and policies including AB32 (California Global Warming Solutions Act of 2006). Through required implementation of the LAGBC, the proposed project would be consistent with local and statewide goals and policies aimed at reducing the generation of GHGs. Therefore, the proposed project's generation of GHG emissions would not make a cumulatively considerable contribution to emissions and impacts would be less than significant.	
b. LESS THAN SIGNIFICANT IMPA	CT The California legislature passed Senate Bill (SB) 375 to connect regional transportation planning to land use decisions made at a local level. SB 375 requires the metropolitan planning organizations to prepare a Sustainable Communities Strategy (SCS) in their regional transportation plans to achieve the per capita GHG reduction targets. For the SCAG region, the SCS is contained in the 2012-2035 Regional Transportation Plan/Sustainable Communities Strategy (RTP/SCS). The 2012-2035 RTP/SCS focuses the majority of new housing and job growth in high-quality transit areas and other opportunity areas on existing main streets, in downtowns, and commercial corridors, resulting in an improved jobs-housing balance and more opportunity for transit-oriented development. In addition, SB 743, adopted September 27, 2013, encourages land use and transportation planning decisions and investments that reduce vehicle miles traveled that contribute to GHG emissions, as required by AB 32. The project would provide infill residential development proximate to a major transportation corridor (Crenshaw Boulevard) and would not interfere with SCAG's ability to implement the regional strategies outlined in the 2012-2035 RTP/SCS. The proposed project would provide residential units to meet demand for housing in proximity to urban uses, including transportation/transit and would provide residential ventionment by reducing vehicle trips and corresponding GHG emissions. The proposed project, therefore, would be consistent with	

	Impact?	Explanation	Mitigation Measures
			•
		statewide, regional and local goals and policies aimed at reducing GHG emissions and would result in a less than significant impact related to plans that target the reduction of GHG emissions.	
VIII.	HAZARDS AND HAZARDOUS MATE		
a.	LESS THAN SIGNIFICANT IMPACT	A significant impact would occur if the	
а.		A significant impact would occur if the proposed project would create a significant hazard to the public or the environment through the routine transport, use, or disposal of hazardous materials. Construction of the proposed project would involve the temporary use of potentially hazardous materials, including vehicle fuels, oils, and transmission fluids. Operation of the project would involve the limited use and storage of common hazardous substances typical of those used in multi-family residential developments, including lubricants, paints, solvents, custodial products (e.g., cleaning supplies), pesticides and other landscaping supplies, and vehicle fuels, oils, and transmission fluids. No industrial uses or activities are proposed that would result in the use or discharge of unregulated hazardous materials and/or substances, or create a public hazard through transport, use, or disposal. As a residential development, the proposed project would not involve large quantities of hazardous materials that would require routine transport, use, or disposal. With compliance to applicable standards and regulations and adherence to manufacturer's instructions related to the transport, use, or disposal of hazardous materials, the proposed project would not create a significant hazard to the public or the environment through the routine transport, use, or disposal of hazardous	
		materials, and impacts would be less than significant.	
b.	LESS THAN SIGNIFICANT IMPACT	A significant impact would occur if the proposed project created a significant hazard to the public or environment due to a reasonably foreseeable release of hazardous materials. The existing medical office building on the project site was built in 1954 and therefore may contain asbestos-containing materials (ACMs) and lead-based paint (LBP). Demolition of these buildings would have the potential to release asbestos fibers into the atmosphere if such materials exist and	

	Impact?	Explanation	Mitigation Measures
		they are not properly stabilized or removed prior to demolition activities. The removal of asbestos is regulated by SCAQMD Rule 1403; therefore, any asbestos found on-site would be required to be removed by a certified asbestos containment contractor in accordance with applicable regulations prior to demolition. Similarly, it is likely that lead-based paint is present in buildings constructed prior to 1979. Compliance with existing State laws regarding removal would be required. With this compliance, the proposed project would result in a less than significant impact related to asbestos and LBP.	
с.	LESS THAN SIGNIFICANT IMPACT	Construction activities have the potential to result in the release, emission, handling, and disposal of hazardous materials within one-quarter mile of an existing school. The Marlton School is located approximately 1,000 feet to the north of the project site. The proposed project would provide for an infill development that consists of residential uses. This type of use would be expected to use and store very small amounts of hazardous materials, such as paints, solvents, cleaners, pesticides, etc. Nevertheless, all hazardous materials within the project site would be acquired, handled, used, stored, transported, and disposed of in accordance with all applicable federal, State, and local requirements. With this compliance, the proposed project would result in a less than significant impact related to hazardous materials.	
d.	NO IMPACT	A significant impact would occur if the project site is included on a list of hazardous materials sites compiled pursuant to Government Code Section 65962.5 and would create a significant hazard to the public or the environment. The California Department of Toxic Substances Control (DTSC) maintains a database (EnviroStor) that provides access to detailed information on hazardous waste permitted sites and corrective action facilities, as well as existing site cleanup information. EnviroStor also provides information on investigation, cleanup, permitting, and/or corrective actions that are planned, being conducted, or have been completed under DTSC's oversight. A review of	

	Impact?	Explanation	Mitigation Measures
	Impaori	and the second	
		EnviroStor did not identify any records of hazardous waste facilities on the project site. Therefore, the proposed project would not be located on a site that is included on a list of hazardous materials sites or create a significant hazard to the public or the environment, and no impact would occur.	
e.	NO IMPACT	The project site is not located in an airport land use plan area, or within two miles of any public or public use airports, or private air strips. Therefore, the proposed project would not result in a safety hazard for people residing or working in the project area, and no impacts would occur.	
f.	NO IMPACT	The project site is not located in an airport land use plan area, or within two miles of any public or public use airports, or private air strips. Therefore, the proposed project would not result in a safety hazard for people residing or working in the project area, and no impacts would occur.	
g.	NO IMPACT	The nearest emergency route is Crenshaw Boulevard, approximately 0.3 miles to the east of the project site (City of Los Angeles, Safety Element of the Los Angeles City General Plan, Critical Facilities and Lifeline Systems, Exhibit H, November 1996.) The proposed project would not require the closure of any public or private streets and would not impede emergency vehicle access to the project site or surrounding area. Additionally, emergency access to and from the project site would be provided in accordance with requirements of the Los Angeles Fire Department (LAFD). Therefore, the proposed project would not impair implementation of or physically interfere with an adopted emergency response plan or emergency evacuation plan, and no impact would occur.	
h.	LESS THAN SIGNIFICANT IMPACT	A significant impact would occur if the proposed project exposed people and structures to high risk of wildfire. The project site is located in a highly urbanized area of the City and in a Very High Fire Hazard Severity Zone. The area surrounding the project site is completely developed, with the exception of the hillside on the western edge of the subject site, which contains natural vegetation that may be susceptible to wildfire. However, properties located in Very High Fire Hazard Severity Zones must comply with the Brush Clearance Requirements	

Impact?	Explanation	Mitigation Measures
	of the Fire Code. Division 9 of the Fire Code addresses access, hydrants, and fire flow requirements. Division 9 (Section 57.09.06) establishes fire flow standards. Fire flow is defined as the quantity of water available or needed for fire protection in a given area and is normally measured in gallons per minute ("gpm"), as well as duration of flow. Fire flow adequacy is determined by the type of land use with high-density land uses requiring higher flows from a greater number of hydrants. Division 9 (Section 57.09.06) limits the maximum response distance from a high-density residential development to a fire station to 1.5 miles. Where a response distance is greater than that which is allowable, all structures must be constructed with automatic fire sprinkler systems. The project site and the surrounding area are currently served by one LAFD station: Fire Station 94, located at 4470 Coliseum Street, approximately 1.3 miles northeast of the project site. These regulatory measures will ensure that the project results in a less than significant impact regarding wildland fires.	
I X. HYDROLOGY AND WATER QUALIT		
A. LESS THAN SIGNIFICANT IMPACT	A significant impact would occur if the proposed project discharges water that does not meet the quality standards of agencies which regulate surface water quality and water discharge into storm water drainage systems, or does not comply with all applicable regulations as governed by the Los Angeles Regional Water Quality Control Board (LARWQCB). The proposed project is a residential development with 127 units. As is typical of most non-industrial urban development, stormwater runoff from the proposed project has the potential to introduce small amounts of pollutants into the stormwater system. Pollutants would be associated with runoff from landscaped areas (pesticides and fertilizers) and paved surfaces (ordinary household cleaners). Thus, the proposed project would be required to comply with the National Pollutant Discharge Elimination System (NPDES) standards and the City's Stormwater and Urban Runoff Pollution Control regulations (Ordinance No. 172,176 and No. 173,494) to ensure pollutant loads from the project	

Impact?	Explanation	Mitigation Measures
	site are minimized for downstream receiving waters. The Stormwater and Urban Runoff Pollution Control Ordinances contain requirements for construction activities and operation of development and redevelopment projects to integrate low impact development practices and standards for stormwater pollution mitigation, and maximize open, green and pervious space on all developments and redevelopments consistent with the City's landscape ordinance and other related requirements in the City's Development Best Management Practices (BMPs) Handbook. Conformance would be ensured during the City's building plan review and approval process. Therefore, the proposed project would result in less than significant impacts and would not violate water quality standards, waste discharge requirements, or stormwater NPDES permits or otherwise substantially	
. NO IMPACT	degrade water quality. A significant impact would occur if the proposed project would substantially deplete groundwater or interferes with groundwater recharge. The proposed project would not require the use of groundwater at the project site. Potable water would be supplied by the Los Angeles Department of Water and Power (LADWP), which draws its water supplies from distant sources for which it conducts its own assessment and mitigation of potential environmental impacts. Therefore, the project would not require direct additions or withdrawals of groundwater. Excavation to accommodate subterranean levels is not proposed at a depth that would result in the interception of existing aquifers or penetration of the existing water table. In addition, since the existing project site is mostly impervious, the proposed project would not reduce any existing percolation of surface water into the groundwater table. Therefore, project development would not impact groundwater supplies or	

	Impact?		Explanation	Mitigation Measures
С.	LESS THAN SIGNIFICANT IMPAC	Γ	A significant impact would occur if the proposed project would substantially alter the drainage pattern of an existing stream or river so that erosion or siltation would result. There are no streams or rivers located in the project vicinity. Project construction would temporarily expose on-site soils to surface water runoff. However, compliance with construction-related BMPs and/or the Storm Water Pollution Prevention Plan (SWPPP) would control and minimize erosion and siltation. During project operation, storm water or any runoff irrigation waters would be directed into existing storm drains that are currently receiving surface water runoff under existing conditions. Since the project site is almost entirely impervious, impermeable surfaces resulting from the development of the proposed project would not substantially change the volume or direction of storm water runoff. Accordingly, significant alterations to existing drainage patterns within the project site and surrounding area would not occur. Therefore, the proposed project would result in less than significant impact related to the alteration of drainage patterns and on- or off-site erosion or siltation.	
d.	LESS THAN SIGNIFICANT IMPAC	Т	A significant impact would occur if the proposed project would substantially alter the drainage pattern of an existing stream or river such that flooding would result. There are no streams or rivers located in the project vicinity. During project operation, storm water or any runoff irrigation waters would be directed into existing storm drains that are currently receiving surface water runoff under existing conditions. Impermeable surfaces resulting from the development of the project would not substantially change the volume of stormwater runoff in a manner that would result in flooding on- or off-site. Accordingly, significant alterations to existing drainage patterns within the site and surrounding area would not occur. Therefore, the proposed project would result in less than significant impacts related to the alteration of drainage patterns and on- or off-site flooding.	

Mitigation

	0	Mitigation
Impact?	Explanation	Measures

e.	LESS THAN SIGNIFICANT IMPACT	A significant impact would occur if runoff water would exceed the capacity of existing or planned storm drain systems serving the project site, or if the proposed project would substantially increase the probability that polluted runoff would reach the storm drain system. Site-generated surface water runoff would continue to flow to the City's storm drain	
		system. Impermeable surfaces resulting from the development of the project would not significantly change the volume of stormwater runoff. Accordingly, since the volume of runoff from the site would not measurably increase over existing conditions, water runoff after development would not exceed the capacity of existing or planned drainage systems. Any project that creates, adds, or replaces 500 square feet of impervious surface must comply with the Low impact Development (LID) Ordinance or alternatively, the City's Standard Urban Stormwater Mitigation Plan (SUSMP), as an LAMC requirement to address water runoff and storm water pollution. Therefore, the proposed project	
		would result in less than significant impacts related to existing storm drain capacities or water quality.	
f.	NO IMPACT	A significant impact may occur if a project includes potential sources of water pollutants that would have the potential to substantially degrade water quality. The proposed project does not include potential sources of contaminants, which could potentially degrade water quality and would comply with all federal, state and local regulations governing stormwater discharge. Therefore, no impact would occur.	
g.	NO IMPACT	A significant impact would occur if the proposed project would be located within a 100-year or 500-year floodplain or would impede or redirect flood flows. According to the Safety Element of the City of Los Angeles General Plan Safety Element of the Los Angeles City General Plan, Critical Facilities and Lifeline Systems, Exhibit F, the project site is not located within a 100-year or 500-year floodplain. Therefore, the proposed project would not be located in such areas, and no impact related to flood zones would occur.	

Impact?	Explanation	Mitigation Measures
n. NO IMPACT	A significant impact would occur if the proposed project would be located within a 100-year or 500-year floodplain or would impede or redirect flood flows. According to the Safety Element of the City of Los Angeles General Plan Safety Element of the Los Angeles City General Plan, Critical Facilities and Lifeline Systems, Exhibit F, the project site is not located within a 100-year or 500-year floodplain. Therefore, the proposed project would not be located in such areas, and no impact related to flood zones would occur.	
. NO IMPACT	A significant impact would occur if the proposed project would be located within an area susceptible to flooding as a result of the failure of a levee or dam. The project site and the surrounding areas are not located within a flood hazard area. Accordingly, the proposed project would not expose people or structures to a significant risk of loss, injury, or death involving flooding. Therefore, the proposed project would have no impact related to flooding.	
i. NO IMPACT	A significant impact would occur if the proposed project would be located within an area susceptible to inundation by seiche, tsunami, or mudflow. A seiche is an oscillation of a body of water in an enclosed or semi-enclosed basin, such as a reservoir, harbor, or lake. A tsunami is a great sea wave produced by a significant undersea disturbance. Mudflows result from the down slope movement of soil and/or rock under the influence of gravity. The project site and the surrounding areas are not located near a water body to be inundated by seiche. Similarly, the project site and the surrounding areas are located approximately 7.3 miles east of the Pacific Ocean. Therefore, the project would have no impact related to inundation by seiche, tsunami, or mudflow.	
K. LAND USE AND PLANNING		
a. NO IMPACT	A significant impact would occur if the proposed project would be sufficiently large or configured in such a way so as to create a physical barrier within an established community. A physical division of an established community is caused by an impediment to through travel or a physical barrier, such as a new freeway with limited access between	
ENV-2015-780-MND		Page 38 of

	Impact?	Explanation	Mitigation Measures
		neighborhoods on either side of the freeway, or major street closures. The proposed project would not involve any street vacation or closure or result in development of new thoroughfares or highways. The proposed project, the construction of new residential, infill development in an urbanized area in Los Angeles, would not divide an established community. Therefore, no impact would occur.	
b.	LESS THAN SIGNIFICANT IMPACT	A significant impact may occur if a project is inconsistent with the General Plan or zoning designations currently applicable to the project site, and would cause adverse environmental effects, which the General Plan and zoning ordinance are designed to avoid or mitigate. The site is located within the West Adams-Baldwin Hills-Leimert Community Plan Area and is zoned RD2-1 with a General Plan land use designation of Low Medium II Residential. The proposed project includes a request to amend the General Plan Land Use designation for the site from Low Medium II Residential to Medium Residential, and to change the zone for the site from RD2-1 to R3-1 in order to develop a 127-unit residential building. The RD2 zone permits a development density of 2,000 square feet per dwelling unit, a Floor Area Ratio (FAR) of 3:1, and a height of 45 feet, which would permit 41 base dwelling units and a maximum of 56 units with a Density Bonus Incentive. The R3 zone permits a development density of 800 square feet per dwelling unit, a FAR of 3:1, and a height limit of 45 feet, which would permit 103 base dwelling units and a maximum of 140 units with a Density Bonus Incentive. The project request a waiver of development standards not on the menu of Density Bonus Incentives, to increase the height of the building from 45 feet to 56 feet. The project site is located in a Very High Fire Hazard Severity Zone, and therefore not eligible for on-menu Density Bonus Incentives. The project is setting aside 9 units for Very Low Income residents, which qualifies the project for a 23% increase in density. The proposed project is generally consistent with land use policies, and conforms to the regulations of the Density Bonus Ordinance which would permit the additional density based on the	

	Impact?	Explanation	Mitigation Measures
		percentage of affordable units provided. Therefore, the impacts from the proposed project related to land use policies and regulations would be less than significant.	
C.	NO IMPACT	A significant impact would occur if the proposed project were located within an area governed by a habitat conservation plan or natural community conservation plan. The project site is not subject to any habitat conservation plan or natural community conservation plan. Therefore, no impact would occur.	
XI. I	MINERAL RESOURCES		
a.	NO IMPACT	A significant impact would occur if the proposed project would result in the loss of availability of known mineral resources of regional value or locally-important mineral resource recovery site. The project site is not classified by the City as containing significant mineral deposits. The project site is currently designated for Low Medium II Residential uses and not as a mineral extraction land use. In addition, the project site is not identified by the City as being located in an oil field or within an oil drilling area. Therefore, the proposed project would not result in the loss of availability of any known, regionally- or locally-valuable mineral resource, and no impact would occur.	
b.	NO IMPACT	A significant impact would occur if the proposed project would result in the loss of availability of known mineral resources of regional value or locally-important mineral resource recovery site. The project site is not classified by the City as containing significant mineral deposits. The project site is currently designated for Low Medium II Residential uses and not as a mineral extraction land use. In addition, the project site is not identified by the City as being located in an oil field or within an oil drilling area. Therefore, the proposed project would not result in the loss of availability of any known, regionally- or locally-valuable mineral resource, and no impact would occur.	
XII.	NOISE		
a.	LESS THAN SIGNIFICANT IMPACT	The City of Los Angeles has established policies and regulations concerning the generation and control of noise that could adversely affect its citizens and noise-sensitive land uses. Construction activity would result in temporary	

	Impact?	Explanation	Mitigation Measures
		increases in ambient noise levels in the project area on an intermittent basis. Noise levels would fluctuate depending on the construction phase, equipment type and duration of use, distance between the noise source and receptor, and presence or absence of noise attenuation barriers. Construction noise for the project will cause a temporary increase in the ambient noise levels, but will be subject to the LAMC Sections 112.05 (Maximum Noise Level of Powered Equipment or Powered Hand Tools) and 41.40 (Noise Due to Construction, Excavation Work – When Prohibited) regarding construction hours (between 7:00 a.m. and 10:00 p. m.) and construction equipment noise thresholds. The project shall comply with the City of Los Angeles General Plan Noise Element and Ordinance No. 161,574, which prohibits the emission of creation of noise beyond certain levels at adjacent uses unless technically infeasible, and therefore, the impacts	
b.	LESS THAN SIGNIFICANT IMPACT	would be less than significant. Construction activities can generate varying degrees of vibration, depending on the construction procedures and the type of construction equipment used. High levels of vibration may cause physical personal injury or damage to buildings. However, vibrations rarely affect human health. The operation of construction equipment generates vibrations that spread through the ground and diminish with distance from the source. Unless heavy construction activities are conducted extremely close (within a few feet) to the neighboring structures, vibrations from construction activities rarely reach the levels that damage structures. The building to the east of the existing structure is located approximately 86 feet away, the building to the north is located approximately 136 feet away, and the building to the west is located approximately 145 feet away. By complying with regulations, the project would result in a less than significant impact related to construction vibration.	
c.	LESS THAN SIGNIFICANT IMPACT	A significant impact would occur if the project caused a substantial permanent increase in noise levels above existing ambient levels. New stationary sources of noise, such as rooftop mechanical HVAC equipment, would be installed on the	

	Impact?	Explanation	Mitigation Measures
		proposed development. The design of the equipment will be required to comply with LAMC Section 112.02, which prohibits noise from air conditioning, refrigeration, heating, pumping, and filtering equipment from exceeding the ambient noise level on the premises of other occupied properties by more than five dBA. With implementation of the regulations that address rooftop mechanical equipment, a substantial permanent increase for nearby sensitive receptors would be reduced to a less than significant level.	
d.	LESS THAN SIGNIFICANT IMPACT	A significant impact would occur if the project resulted in substantial temporary or periodic increase in ambient noise levels. As discussed above, impacts are expected to be less than significant for construction and operational noise and vibration.	
e.	NO IMPACT	A significant impact would occur if the proposed project would expose people residing or working in the project area to excessive noise levels from a public airport or public use airport. The proposed project is not located within two miles of a public airport or public use airport. The nearest airport is the Los Angeles International Airport, located approximately 4.7 miles southwest of the project site. The project site is outside of the Los Angeles International Airport Land Use Plan. Accordingly, the proposed project would not expose people working or residing in the project area to excessive noise levels from a public airport or public use airport. Therefore, no impact would occur.	
f.	NO IMPACT	A significant impact would occur if the proposed project would expose people residing or working in the project area to excessive noise levels from a private airstrip. The proposed project is not within the vicinity of a private airstrip. Accordingly, the proposed project would not expose people working or residing in the project area to excessive noise levels from a private airstrip. Therefore, no impact would occur.	

	(	Mitigation
Impact?	Explanation	Measures

a.	LESS THAN SIGNIFICANT IMPACT	A potentially significant impact would	
<b>.</b>		occur if the proposed project would	
		induce substantial population growth that	
		would not have otherwise occurred as	
		rapidly or in as great a magnitude. The	
		proposed project would result in the	
		development of 127 residential units. The	
		increase in residential population	
		resulting from the proposed project would	
		not be considered substantial in consideration of anticipated growth for the	
		West Adams-Baldwin Hills-Leimert	
		Community Plan, and is within the	
		Southern California Association of	
		Governments' (SCAG) 2020 population	
		projections for the City in their 2012-2035	
		Regional Transportation Plan. The project	
		would meet a growing demand for	
		housing near jobs and transportation	
		centers, consistent with State, regional	
		and local regulations designed to reduce	
		trips and greenhouse gas emissions.	
		Operation of the proposed project would	
		not induce substantial population growth	
		in the project area, either directly or	
		indirectly. Therefore, impacts would be less than significant.	
b.	NO IMPACT	A potentially significant impact would	
		occur if the proposed project would displace a substantial quantity of existing	
		residences or a substantial number of	
		people. The proposed project would not	
		result in the demolition of any existing	
		residential units as the site is occupied by	
		a medical office building. Therefore, no	
		impact would occur.	
c.	NO IMPACT	A potentially significant impact would	
		occur if the proposed project would	
		displace a substantial quantity of existing	
		residences or a substantial number of	
		people. The proposed project would not	
		result in the demolition of any existing residential units as the site is occupied by	
		a medical office building. Therefore, no	
		impact would occur.	
YIV			
	LESS THAN SIGNIFICANT IMPACT	A significant impact would occur if the Los	
a.	LESS I MAIN SIGNIFICANT IMPACT	Angeles Fire Department (LAFD) could	
		not adequately serve the proposed	
		project, necessitating a new or physically	
		altered station. The project site and the	
		surrounding area are currently served by	
		one LAFD station: Fire Station 94, located	
		at 4470 Coliseum Street, approximately	
		1.3 miles northeast of the project site. The	
		proposed project would result in a net	
ieni) (			

Impact?		Explanation	Mitigation Measures
	1	increase of 127 units, which could	1
		increase the number of emergency calls	
		and demand for LAFD fire and emergency	
		services. To maintain the level of fire	
		protection and emergency services, the	
		LAFD may require additional fire	
		personnel and equipment. It is not	
		anticipated that there would be a need to	
		build a new or expand an existing fire	
		station to serve the proposed project and	
		maintain acceptable service ratios,	
		response times, or other performance	
		objectives for fire protection. By analyzing	
		data from previous years and	
		continuously monitoring current data	
		regarding response times, types of	
		incidents, and call frequencies, LAFD can	
		shift resources to meet local demands for	
		fire protection and emergency services.	
		The proposed project would neither	
		create capacity or service level problems	
		nor result in substantial adverse physical	
		impacts associated with the provision of	
		new or physically altered governmental	
		facilities in order to maintain acceptable	
		service ratios, response times or other	
		performance objectives for fire protection.	
		The project site is located in a highly	
		urbanized area of the City and in a Very	
		High Fire Hazard Severity Zone. The area	
		surrounding the project site is completely	
		developed, with the exception of the	
		hillside on the western edge of the subject	
		site, which contains natural vegetation	
		that may be susceptible to wildfire.	
		However, properties located in Very High	
		Fire Hazard Severity Zones must comply	
		with the Brush Clearance Requirements	
		of the Fire Code. Division 9 of the Fire	
		Code addresses access, hydrants, and	
		fire flow requirements. Division 9 (Section	
		57.09.06) establishes fire flow standards.	
		Fire flow is defined as the quantity of	
		water available or needed for fire	
		protection in a given area and is normally	
		measured in gallons per minute ("gpm"),	
		as well as duration of flow. Fire flow	
		adequacy is determined by the type of	
		land use with high?density land uses	
		requiring higher flows from a greater	
		number of hydrants. Division 9 (Section	
		57.09.06) limits the maximum response	
		distance from a high?density residential	
		development to a fire station to 1.5 miles.	
		Where a response distance is greater	
		than that which is allowable, all structures	
		must be constructed with automatic fire	

		Evaluation	Mitigation Measures
	Impact?	Explanation	measures
		sprinkler systems. These regulatory measures will ensure that the proposed project would result in a less than significant impact related to Fire Protection.	
b.	LESS THAN SIGNIFICANT IMPACT	A significant impact would occur if the Los Angeles Police Department (LAPD) could not adequately serve the proposed project, necessitating a new or physically altered station. The proposed project would result in a net increase of 127 units and could increase demand for police service. The project site and the surrounding area are currently served by LAPD's Southwest Community Police Station, located at 1546 W. Martin Luther King Jr. Boulevard, approximately 2.3 miles east of the project site. Prior to the issuance of a building permit, the LAPD would review the project plans to ensure that the design of the project follows the LAPD's Design Out Crime Program, an initiative that introduces the techniques of Crime Prevention Through Environmental Design (CPTED) to all City departments beyond the LAPD. Through the incorporation of these techniques into the project design, in combination with the safety features already incorporated into the proposed project, the project should neither create capacity/service level problems nor result in substantial adverse physical impacts associated with the provision of new or physically altered governmental facilities in order to maintain acceptable service ratios, response times or other performance objectives for police protection. Therefore, the proposed project would result in a less than significant impact related to police protection services.	
c.	LESS THAN SIGNIFICANT IMPACT	A significant impact would occur if the proposed project would include substantial employment or population growth, which could generate a demand for school facilities that would exceed the capacity of the school district. The proposed project would add 127 residential units, which could increase enrollment at schools that service the area. However, development of the proposed project would be subject to California Government Code Section 65995, which would allow LAUSD to collect impact fees from developers of new residential and commercial space.	

	Impact?	Explanation	Mitigation Measures
			·
		Conformance to California Government Code Section 65995 is deemed to provide full and complete mitigation of impacts to school facilities. Therefore, the proposed project would result in a less than significant impact to public schools.	
d.	LESS THAN SIGNIFICANT IMPACT	A significant impact would occur if the proposed project would exceed the capacity or capability of the local park system to serve the proposed project. The City of Los Angeles Department of Recreation and Parks (RAP) is responsible for the provision, maintenance, and operation of public recreational and park facilities and services in the City. The proposed project would result in a net increase of 127 units, which could result in increased demand for parks and recreation facilities. The proposed project would include approximately 22,277 square feet of open space, including a recreation deck, roof deck, private balconies, and community rooms. These project features would reduce the demand for park space created by the proposed project. Pursuant to Section 12.33 of the LAMC, the applicant shall pay the applicable fee for the construction of dwelling units. Therefore, the proposed project would not create capacity or service level problems, or result in substantial physical impacts associated with the provision or new or altered parks facilities. Accordingly, the proposed project would result in a less	
e.		A significant impact on park facilities. A significant impact would occur if the proposed project would result in substantial employment or population growth that could generate a demand for other public facilities, including libraries, which exceed the capacity available to serve the project site, necessitating new or physically altered public facilities, the construction of which would cause significant environmental impacts. The proposed project would result in a net increase of 127 units, which could result in increased demand for library services and resources of the Los Angeles Public Library System. However, the proposed project would not create substantial capacity or service level problems that would require the provision of new or physically public facilities in order to maintain an acceptable level of service for	

÷	Immed 2	Explanation	Mitigation Measures
	Impact?	Explanation	incasures
		libraries and other public facilities. Therefore, the proposed project would result in a less than significant impact on other public facilities.	
XV.	RECREATION		
a.	LESS THAN SIGNIFICANT IMPACT	A significant impact would occur if the proposed project would exceed the capacity or capability of the local park system to serve the proposed project. The City of Los Angeles Department of Recreation and Parks (RAP) is responsible for the provision, maintenance, and operation of public recreational and park facilities and services in the City. The proposed project would result in a net increase of 127 units, which could result in increased demand for parks and recreation facilities. The proposed project would include approximately 22,277 square feet of open space, including a recreation deck, roof deck, private balconies, and community rooms. These project features would reduce the demand for park space created by the proposed project. Pursuant to Section 12.33 of the LAMC, the applicant shall pay the applicable fee for the construction of dwelling units. Therefore, the proposed project would not create capacity or service level problems, or result in substantial physical impacts associated with the provision or new or altered parks facilities. Accordingly, the proposed project would result in a less than significant impact on park facilities.	
b.	LESS THAN SIGNIFICANT IMPACT	A significant impact would occur if the proposed project would exceed the capacity or capability of the local park system to serve the proposed project. The City of Los Angeles Department of Recreation and Parks (RAP) is responsible for the provision, maintenance, and operation of public recreational and park facilities and services in the City. The proposed project would result in a net increase of 127 units, which could result in increased demand for parks and recreation facilities. The proposed project would include approximately 22,277 square feet of open space, including a recreation deck, roof deck, private balconies, and community rooms. These project features would reduce the demand for park space created by the proposed project. Pursuant to Section 12.33 of the LAMC, the	

	Impact?	Explanation	Mitigation Measures
			•
		applicant shall pay the applicable fee for the construction of dwelling units. Therefore, the proposed project would not create capacity or service level problems, or result in substantial physical impacts associated with the provision or new or altered parks facilities. Accordingly, the proposed project would result in a less than significant impact on park facilities.	
XVI	TRANSPORTATION/TRAFFIC		
а.	LESS THAN SIGNIFICANT IMPACT	A significant impact may occur if the project conflicts with an applicable plan, ordinance, or policy establishing measures of effectiveness for the performance of the circulation system. The Los Angeles Department of Transportation (LADOT) has reviewed the traffic analysis prepared by Raju Associates, dated February, 2015, for the proposed project. Future traffic has been analyzed for impact at five intersections: Don Felipe Drive & Stocker Street, Santa Rosalia Drive & Marlton Avenue, Santa Rosalia Drive & Stocker Street, Crenshaw Boulevard & Martin Luther King Jr. Boulevard, and Crenshaw Boulevard & Stocker Street. The project is estimated to generate a net increase of 793 daily trips, 58 trips in the a.m. peak hour, and 77 trips in the p.m. peak hour. In order to evaluate the effects of the project's traffic on the available transportation infrastructure, LADOT measured the significance of the impacts in terms of change to the volume-to-capacity (V/C) ratio with the proposed project. Based on LADOT traffic impact criteria, the proposed project is not expected to generate significant traffic impacts at any of the five intersections identified for detailed analysis. Therefore, impacts would be less than significant.	
b.	LESS THAN SIGNIFICANT IMPACT	A significant impact may occur if the proposed project individually or cumulatively exceeded the service standards of the Los Angeles County Metropolitan Transportation Authority (Metro) Congestion Management Program (CMP). This program was created statewide as a result of Proposition 111 and has been implemented locally by Metro. The CMP for Los Angeles County requires that the traffic impacts of individual development projects of potential regional significance be analyzed. Specific arterial roadways	

	Impact?	Explanation	Mitigation Measures
		and all State highways comprise the CMP system, and a total of 164 intersections are identified for monitoring throughout Los Angeles County. The local CMP requires that all CMP monitoring intersections be analyzed where a project would likely add more than 50 trips during either the a.m. or p.m. peak hours. LADOT has reviewed the traffic analysis prepared by Raju Associates, dated February, 2015, for the proposed project. The project's future traffic estimate has been analyzed five intersections: Don Felipe Drive & Stocker Street, Santa Rosalia Drive & Marlton Avenue, Santa Rosalia Drive & Stocker Street, Crenshaw Boulevard & Martin Luther King Jr. Boulevard, and Crenshaw Boulevard & Stocker Street. The project is estimated to generate a net increase of 793 daily trips, 58 trips in the a.m. peak hour, and 77 trips in the p.m. peak hour. The traffic assessment letter from LADOT, dates July 1, 2015, determined that despite the increase in trips generated by this project, the impacts related to traffic at the above named intersections is expected to be less than significant.	
c.	NO IMPACT	A significant impact would occur if the proposed project would cause a change in air traffic patterns that would result in a substantial safety risk. The proposed project does not include an aviation component or include features that would interfere with air traffic patterns. Therefore, no impact would occur.	
d.	LESS THAN SIGNIFICANT WITH MITIGATION INCORPORATED		XVI-30, XVI-40, XVI-50, XVI-60

Impact?	Explanation	Mitigation Measures
e. NO IMPACT	A significant impact may occur if the project design threatened the ability of emergency vehicles to access and serve the project site or adjacent uses. The nearest emergency/disaster route to the project site is Crenshaw Boulevard to the east (City of Los Angeles, General Plan Safety Element Exhibit H, Critical Facilities & Lifeline Systems). The proposed project would not require the closure of any public or private streets and would not impede emergency vehicle access to the project site or surrounding area. Additionally, emergency access to and from the project site would be provided in accordance with requirements of the Los Angeles Fire Department (LAFD). Therefore, the proposed project would not result in inadequate emergency access, and no impact would occur.	
NO IMPACT	A significant impact may occur if the proposed project would conflict with adopted policies or involve modification of existing alternative transportation facilities located on- or off-site. The proposed project would not require the disruption of public transportation services or the alteration of public transportation routes. Furthermore, the proposed project would not interfere with any Class I or Class II bikeway systems. Since the proposed project would not modify or conflict with any alternative transportation policies, plans or programs, it would have no impact on such programs.	
VII. UTILITIES AND SERVICE SYSTEM	S	
A. LESS THAN SIGNIFICANT IMPACT	A significant impact would occur if the proposed project would exceed wastewater treatment requirements of the Los Angeles Regional Water Quality Control Board (LARWQCB). It is important to consider the existing and anticipated wastewater generation of the project in relation to current average daily flows experienced at Hyperion Treatment Plant (HTP), as well as in proportion to remaining capacity of the system. The HTP experiences an average daily flow of 362 million gallons per day (mgd), below a capacity of 450 mgd. As a proportion of total average daily flow experienced by the HTP, the wastewater generation of the proposed project would account for a small percentage of average daily wastewater flow. This increase in wastewater flow would not jeopardize the	

	Impact?	Explanation	Mitigation Measures
	inipaot.	and prantation	
		HTP to operate within its established wastewater treatment requirements. Furthermore, all wastewater from the project would be treated according to requirements of the NPDES permit authorized by the LARWQCB. Therefore, the proposed project would result in a less than significant impact related to wastewater treatment requirements.	
b.	LESS THAN SIGNIFICANT IMPACT	A significant impact would occur if the proposed project would increase water consumption or wastewater generation to such a degree that the capacity of facilities currently serving the project site would be exceeded. The Los Angeles Department of Water and Power (LADWP) conducts water planning based on forecast population growth. Accordingly, the increase in residential population resulting from the proposed project would not be considered substantial in consideration of anticipated growth. The addition of 127 units as a result of the proposed project would be consistent with Citywide growth, and, therefore, the project demand for water is not anticipated to require new water supply entitlements and/or require the expansion of existing or construction of new water treatment facilities beyond those already considered in the LADWP 2010 Urban Water Management Plan. Thus, it is anticipated that the proposed project would not create any water system capacity issues, and there would be sufficient reliable water supplies available to meet project demands. Prior to any construction activities, the project applicant would be required to coordinate with the City of Los Angeles Bureau of Sanitation (BOS) to determine the exact wastewater conveyance requirements of the proposed project, and any upgrades to the wastewater lines in the vicinity of the project site that are needed to adequately serve the proposed project would be undertaken as part of the project. Therefore, the proposed project would have a less than significant impact related to water or wastewater infrastructure.	

	Impact?	Explanation	Mitigation Measures
c.	LESS THAN SIGNIFICANT IMPACT	A significant impact would occur if the proposed project would increase surface water runoff, resulting in the need for expanded off-site storm water drainage facilities. Development of the proposed project would maintain existing drainage patterns; site-generated surface water runoff would continue to flow to the City's storm drain system. Since the project site is almost entirely impervious, impermeable surfaces resulting from the development of the project would not significantly change the volume of stormwater runoff. Accordingly, since the volume of runoff from the site would not measurably increase over existing conditions, the proposed project would not create or contribute runoff water that would exacerbate any existing deficiencies in the storm drain system or provide substantial additional sources of polluted runoff. Therefore, the proposed project would result in a less than	
d.	LESS THAN SIGNIFICANT IMPACT	significant impact related to existing storm drain capacities. A significant impact would occur if the	
		proposed project would increase water consumption or wastewater generation to such a degree that the capacity of facilities currently serving the project site would be exceeded. The Los Angeles Department of Water and Power (LADWP) conducts water planning based on forecast population growth. Accordingly, the increase in residential population resulting from the proposed project would not be considered substantial in consideration of anticipated growth. The addition of 127 units as a result of the proposed project would be consistent with Citywide growth, and, therefore, the project demand for water is not anticipated to require new water supply entitlements and/or require the expansion of existing or construction of new water treatment facilities beyond those already considered in the LADWP 2010 Urban Water Management Plan. Thus, it is anticipated that the proposed project would not create any water system capacity issues, and there would be sufficient reliable water supplies available to meet project demands. Prior to any construction activities, the project applicant would be required to coordinate with the City of Los Angeles Bureau of Sanitation (BOS) to determine the exact	

	Explanation	Mitigation Measures
Impact?	Explanation	Medoureo
	wastewater conveyance requirements of the proposed project, and any upgrades to the wastewater lines in the vicinity of the project site that are needed to adequately serve the proposed project would be undertaken as part of the project. Therefore, the proposed project would have a less than significant impact related to water or wastewater infrastructure.	
e. LESS THAN SIGNIFICANT IMPACT	A significant impact would occur if the proposed project would increase water consumption or wastewater generation to such a degree that the capacity of facilities currently serving the project site would be exceeded. The Los Angeles Department of Water and Power (LADWP) conducts water planning based on forecast population growth. Accordingly, the increase in residential population resulting from the proposed project would not be considered substantial in consideration of anticipated growth. The addition of 127 units as a result of the proposed project would be consistent with Citywide growth, and, therefore, the project demand for water is not anticipated to require new water supply entitlements and/or require the expansion of existing or construction of new water treatment facilities beyond those already considered in the LADWP 2010 Urban Water Management Plan. Thus, it is anticipated that the proposed project would not create any water system capacity issues, and there would be sufficient reliable water supplies available to meet project demands. Prior to any construction activities, the project applicant would be required to coordinate with the City of Los Angeles Bureau of Sanitation (BOS) to determine the exact wastewater conveyance requirements of the proposed project, and any upgrades to the wastewater lines in the vicinity of the project site that are needed to adequately serve the proposed project would be undertaken as part of the project. Therefore, the proposed project would have a less than significant impact related to water or wastewater infrastructure.	

	Impact?	Explanation	Mitigation Measures
f.	LESS THAN SIGNIFICANT IMPACT	A significant impact would occur if the proposed project's solid waste generation exceeded the capacity of permitted landfills. The Los Angeles Bureau of Sanitation (BOS) and private waste management companies are responsible for the collection, disposal, and recycling of solid waste within the City, including the project site. Solid waste during the operation of the proposed project is anticipated to be collected by the BOS and private waste haulers, respectively. Solid waste collected from the proposed project is anticipated to be hauled to Sunshine Canyon Landfill. In compliance with Assembly Bill (AB) 939, the project applicant would be required to implement a Solid Waste Diversion Program and divert at least 50 percent of the solid waste generated by the project from the Sunshine Canyon Landfill. The proposed project would also comply with all federal, State, and local regulations related to solid waste. Therefore, the proposed project would have a less than significant impact related to solid waste.	
g.	LESS THAN SIGNIFICANT IMPACT	A significant impact would occur if the proposed project's solid waste generation exceeded the capacity of permitted landfills. The Los Angeles Bureau of Sanitation (BOS) and private waste management companies are responsible for the collection, disposal, and recycling of solid waste within the City, including the project site. Solid waste during the operation of the proposed project is anticipated to be collected by the BOS and private waste haulers, respectively. Solid waste collected from the proposed project is anticipated to be hauled to Sunshine Canyon Landfill. In compliance with Assembly Bill (AB) 939, the project applicant would be required to implement a Solid Waste Diversion Program and divert at least 50 percent of the solid waste generated by the project from the Sunshine Canyon Landfill. The proposed project would also comply with all federal, State, and local regulations related to solid waste. Therefore, the proposed project would have a less than significant impact related to solid waste.	

	(	Mitigation
Impact?	Explanation	Measures
impaor.		

a.	LESS THAN SIGNIFICANT IMPACT	Based on the analysis in this Initial Study, the proposed project would not have the potential to degrade the quality of the environment, substantially reduce the habitat of fish or wildlife species, cause a fish or wildlife population to drop below self-sustaining levels, threaten to eliminate a plant or animal community, or reduce the number or restrict the range of a rare or endangered plant or animal. Implementation of the mitigation measures identified and compliance with existing regulations would reduce impacts to less than significant levels.	
b.	LESS THAN SIGNIFICANT IMPACT	A significant impact may occur if the proposed project, in conjunction with the related projects, would result in impacts that are less than significant when viewed separately but significant when viewed together. Although projects may be constructed in the project vicinity, the cumulative impacts to which the proposed project would contribute would be less than significant. None of these potential impacts are considered cumulatively considerable, and implementation of the mitigation measures identified will ensure that cumulative impacts will be less than significant.	
C.	LESS THAN SIGNIFICANT IMPACT	A significant impact may occur if the proposed project has the potential to result in significant impacts, as discussed in the preceding sections. All potential impacts of the proposed project have been identified, and mitigation measures have been prescribed, where applicable, to reduce all potential impacts to less than significant levels. Upon implementation of mitigation measures identified and compliance with existing regulations, the proposed project would not have the potential to result in substantial adverse impacts on human beings either directly or indirectly.	



To:

# CITY OF LOS ANGELES

### INTER-DEPARTMENTAL CORRESPONDENCE

3831 W. Stocker St DOT Case No. CEN 14-42695

Date: July 1, 2015

Karen Hoo, City Planner Department of City Planning

From: Tomas Carranza, Senior Transportation Engineer Department of Transportation

Subject: TRAFFIC ASSESSMENT FOR THE PROPOSED DEVELOPMENT PROJECT LOCATED AT 3831 WEST STOCKER STREET

The Department of Transportation (DOT) has reviewed the traffic analysis prepared by Raju Associates, dated February 2015, for the proposed residential development project located on the northwest corner of Don Felipe Drive and Stocker Street. In order to evaluate the effects of the project's traffic on the available transportation infrastructure, the significance of the project's traffic impacts is measured in terms of change to the volume-to-capacity (V/C) ratio between the "future no project" and the "future with project" scenarios. This change in the V/C ratio is compared to established threshold standards to assess the project-related traffic impacts. Based on DOT's traffic impacts at the five study intersections identified for detailed analysis. The results of the traffic impact analysis, which adequately evaluated the project's traffic impacts on the surrounding community, are summarized in **Attachment 1**.

# DISCUSSION AND FINDINGS

## A. Project Description

The project proposes to construct 127 apartment units on a site that is currently occupied by a medical office building that will be removed. The study indicated that 215 parking spaces would be provided on-site with vehicular access accommodated via a two-way driveway on Don Felipe Drive and on a private drive aisle located along the northern boundary of the project that connects to Don Felipe Drive. The project is expected to be completed by 2017.

#### B. <u>Trip Generation</u>

The project is estimated to generate a net increase of 793 daily trips, 58 trips in the a.m. peak hour, and 77 trips in the p.m. peak hour. The trip generation estimates are based on formulas published by the Institute of Transportation Engineers (ITE) <u>Trip Generation</u>, 9<sup>th</sup> Edition, 2012. A copy of the trip generation table can be found in **Attachment 2**.

<sup>&</sup>lt;sup>1</sup> Per the DOT Traffic Study Policies and Procedures, a significant impact is identified as an increase in the Critical Movement Analysis (CMA) value, due to project related traffic, of 0.01 or more when the final ("with project") Level of Service (LOS) is LOS E or F; an increase of 0.020 or more when the final LOS is LOS D; or an increase of 0.040 or more when the final LOS is LOS C.



## PROJECT REQUIREMENTS

# A. Construction Impacts

DOT recommends that a construction work site traffic control plan be submitted to DOT for review and approval prior to the start of any construction work. The plan should show the location of any roadway or sidewalk closures, traffic detours, haul routes, hours of operation, protective devices, warning signs and access to abutting properties. DOT also recommends that construction related traffic be restricted to off-peak hours to the extent possible.

# B. Highway Dedication And Street Widening Requirements

The Mobility Element of the General Plan is currently being updated. A key feature of the updated plan is the revision of street standards to provide a more enhanced balance between traffic flow and other important street functions including transit routes and stops, pedestrian environments, bicycle routes, building design and site access, etc. The updated Mobility Element, which is currently progressing through the City's approval process, recommends that **Stocker Street** be redesignated to a Boulevard II (Major Highway Class II) which would require a 40-foot half-width roadway within a 55-foot half-width right-of-way. **Don Felipe Drive** would continue to be designated a Collector Street which would require a 22-foot half-width roadway within a 32-foot half-width right-of-way. **Don Tomaso Drive** would continue to be designated a Local Street which would require a 20-foot half-width roadway within a 30-foot half-width right-of-way.

The new designations and dimensions identified in the updated Mobility Element, which were approved by the City Planning Commission on May 28, 2015, have gone through extensive public review and internal City review by DOT, City Planning, BOE and the Bureau of Street Services. Although not yet adopted by the City Council, DOT recommends that the applicant be subject to the roadway dimensions listed above for Stocker Street. The applicant should check with BOE's Land Development Group to determine if there are any other applicable highway dedication, street widening and/or sidewalk requirements for this project.

## C. Parking Requirements

The traffic study stated that 215 parking spaces would be provided by the project. The applicant should check with the Department of Building and Safety on the number of Code-required parking spaces needed for the project.

#### D. Driveway Access and Circulation

The proposed site plan (see **Attachment 3**) is acceptable to DOT; however, review of the study does not constitute approval of the driveway dimensions and internal circulation schemes. This requires separate review and approval and should be coordinated with DOT's Citywide Planning Coordination Section (201 N. Figueroa Street, 4th Floor, Station 3, @ 213-482-7024). In order to minimize potential building design changes, the applicant should contact DOT for driveway width and internal circulation requirements so that such traffic flow considerations are designed and incorporated early into the building and parking layout plans. All new driveways should be Case 2 driveways and any security gates should be a minimum 20 feet

from the property line. All truck loading and unloading should take place on site with no vehicles backing into the project via any of the project driveways.

E. Development Review Fees

An ordinance adding Section 19.15 to the Los Angeles Municipal Code relative to application fees paid to DOT for permit issuance activities was adopted by the Los Angeles City Council in 2009 and updated in 2014. This ordinance identifies specific fees for traffic study review, condition clearance, and permit issuance. The applicant shall comply with any applicable fees per this ordinance.

If you have any questions, please contact Wes Pringle of my staff at (213) 972-8472.

#### Attachments

K:\Letters\2015\CEN15-34655\_2789 olympic bl ts ltr.doc

c: Council District No. 8 Gregg Vandergriff, BOE Crystal Killian, Southern District, DOT Taimour Tanavoli, Case Management, DOT Chris Munoz, Raju Associates

No.         Intersection         Hour         V/C         LOS         in V/C         Image         V/C         LOS         V/C         LOS         V/C         IOS         IOS         V/C         IOS			Peak	Existing (2015) Conditions	l (2015) itions	Existing (2 Project C	Existing (2015) Plus Project Conditions		Project Significant Increase Project	Cumulative (2017) Base Conditions		Cumulative (2017) Plus Project Conditions	(2017) Plus anditions		Project Significant Increase Project
Don Felipe Drive & Stocker Street         AM         0.303         A         0.016         No         0.363         A         0         0           Santa Rosalia Drive & Martton Avenue         PM         0.276         A         0.297         A         0.0016         No         0.363         A         0         0           Santa Rosalia Drive & Martton Avenue         PM         0.407         A         0.417         A         0.0010         No         0.553         A         0<	No.	Intersection	Hour		LOS	VIC	LOS	in V/C	Impact	VIC	LOS	VIC	LOS	in V/C	Impact
PM         0.276         A         0.297         A         0.021         No         0.348         A         0           Santa Rosalia Drive & Martton Avenue         PM         0.407         A         0.417         A         0.010         No         0.553         A         0           Santa Rosalia Drive-Angeles Vista BI & Stocker Street         PM         0.437         A         0.417         A         0.010         No         0.553         A         0           Santa Rosalia Drive-Angeles Vista BI & Stocker Street         PM         0.487         A         0.488         A         0.001         No         0.579         A         0           Crenshaw Boulevard & Martin Luther King Jr. Boulevard         AM         0.720         C         0.723         C         0.003         No         0.849         D         D           Crenshaw Boulevard & Stocker Street         AM         0.718         C         0.723         C         0.0007         No         0.849         D <t< td=""><td>****</td><td>Don Felipe Drive &amp; Stocker Street</td><td>AM</td><td>0.309</td><td>A</td><td>0.325</td><td>٩</td><td>0.016</td><td>No</td><td>0.363</td><td>A</td><td>0.379</td><td>A</td><td>0.016</td><td>No</td></t<>	****	Don Felipe Drive & Stocker Street	AM	0.309	A	0.325	٩	0.016	No	0.363	A	0.379	A	0.016	No
Santa Rosalia Drive & Martton Avenue         AM         0.407         A         0.417         A         0.010         No         0.553         A         0           Santa Rosalia Drive-Angeles Vista BI & Stocker Street         PM         0.437         A         0.443         A         0.006         No         0.553         A         0           Santa Rosalia Drive-Angeles Vista BI & Stocker Street         AM         0.487         A         0.488         A         0.001         No         0.553         A         0           Crenshaw Boulevard & Martin Luther King Jr. Boulevard         AM         0.554         A         0.558         A         0.003         No         0.559         A         0           Crenshaw Boulevard & Martin Luther King Jr. Boulevard         AM         0.720         C         0.0123         No         0.849         B         0           Crenshaw Boulevard & Stocker Street         AM         0.718         C         0.013         No         0.849         D           F         D         0.867         D         D         0.873         D         0.801         No         0.849         D         D           Crenshaw Boulevard & Stocker Street         AM         0.718         C			M	0.276	۷	0.297	A	0.021	No	0.348	A	0.368	A	0.020	No
PM         0.437         A         0.443         A         0.006         No         0.553         A         0           Santa Rosalia Drive-Angeles Vista BI & Stocker Street         AM         0.487         A         0.488         A         0.001         No         0.579         A         0           Crenshaw Boulevard & Martin Luther King Jr. Boulevard         AM         0.720         C         0.723         C         0.003         No         0.849         D         C           Crenshaw Boulevard & Martin Luther King Jr. Boulevard         AM         0.720         C         0.723         C         0.007         No         0.849         D         C         C         C         0.007         No         1.047         F         C         C         C         0.006         No         1.047         F         C         C         C         0.006         No         1.047         F         C         C         C         0.006         No         1.047         F         C         C         0.006         No         0.001         D         0         C         C         C         D         C         D         D         C         C         D         D         D         D<	2		AM	0.407	A	0.417	A	0.010	No	0.524	٨	0.534	A	0.010	No
Santa Rosalia Drive-Angeles Vista BI & Stocker Street         AM         0.487         A         0.488         A         0.001         No         0.579         A           Crenshaw Boulevard & Martin Luther King Jr. Boulevard         AM         0.720         C         0.723         C         0.003         No         0.849         D         C           Crenshaw Boulevard & Martin Luther King Jr. Boulevard         AM         0.720         C         0.723         C         0.003         No         0.849         D         C           Crenshaw Boulevard & Stocker Street         AM         0.718         C         0.718         C         0.0007         No         0.849         D         C			PM	0.437	A	0.443	A	0.006	No	0.553	A	0.559	A	0.006	No
PM         0.554         A         0.558         A         0.004         No         0.669         B           Crenshaw Boulevard & Martin Luther King Jr. Boulevard         AM         0.720         C         0.723         C         0.003         No         0.849         D           PM         0.867         D         0.874         D         0.007         No         1.047         F           Crenshaw Boulevard & Stocker Street         AM         0.718         C         0.718         C         0.000         No         0.801         D           Renshaw Boulevard & Stocker Street         PM         0.877         D         0.883         D         0.006         No         1.001         F	3		AM	0.487	A	0.488	A	0.001	No	0.579	A	0.581	A	0.002	No
Crenshaw Boulevard & Martin Luther King Jr. Boulevard         AM         0.720         C         0.723         C         0.003         No         0.849         D           PM         0.867         D         0.874         D         0.007         No         1.047         F           Crenshaw Boulevard & Stocker Street         AM         0.718         C         0.718         C         0.000         No         0.801         D           Crenshaw Boulevard & Stocker Street         PM         0.718         C         0.718         C         0.006         No         0.801         D			Md	0.554	A	0.558	A	0.004	No	0.669	В	0.677	8	0.008	No
PM         0.867         D         0.874         D         0.007         No         1.047         F           Crenshaw Boulevard & Stocker Street         AM         0.718         C         0.006         No         0.801         D           PM         0.877         D         0.883         D         0.006         No         1.001         F	4		AM	0.720	c	0.723	U	0.003	No	0.849	D	0.850	٥	0.001	No
Crenshaw Boulevard & Stocker Street         AM         0.718         C         0.018         C         0.000         No         0.801         D           PM         0.877         D         0.883         D         0.006         No         1.001         F			Mq	0.867	٥	0.874	٥	0.007	No	1.047	ш	1.053	ш	0.006	No
0.877 D 0.883 D 0.006 No 1.001 F	2		AM	0.718	C	0.718	U	0.000	No	0.801	۵	0.801	۵	0.000	No
			M	0.877	۵	0.883	٥	0.006	No	1.001	LL.	1.007	Ľ.	0.006	No

TABLE 5 SUMMARY OF INTERSECTION LEVEL OF SERVICE ANALYSIS

V/C - Volume to Capacity Ratio LOS - Level of Service

# Attachment 1 3831 W. Stocker St

			AN	AM Peak Hour		PN	<b>PM Peak Hour</b>	-
	Size	Daily	N	OUT	TOTAL	N	OUT	TOTAL
Proposed Project Apartments	127 d.u.	893	13	53	66	57	31	88
Project Trip Generation Total - Les	- Less (5%) Transit Trips	848	12	50	62	54	29	83
Existing Use (to be removed) Medical Office	(1,600) s.f.	(58)	(3)	(1)	(4)	(2)	(4)	(9)
Existing Trip Generation Total - Le	- Less (5%) Transit Trips	(55)	(3)	(1)	(4)	(2)	(4)	(9)
Project Net Trip	Trip Generation Total	793	б	49	58	52	25	77
Trip Rates [1] Apartment (ITE Land Use 220) Medical Office (ITE Land Use 720)	Trips per d.u. Trips per 1,000 s.f.	[2] 36.13	20% 79%	80% 21%	[2] 2.39	65% 28%	35% 73%	[2] 3.57

TABLE 3 ESTIMATED PROJECT TRIP GENERATION

.

[1] Trip Generation Manual, 9th Edition, ITE 2012[2] Trip generation rates for apartment was calculated using the following equations:

T = 6.06 (X) + 123.56 T = 0.49 (X) + 3.73 T = 0.55 (X) + 17.65 Daily: AM Peak Hour: PM Peak Hour:

T = Two-way volume of traffic (total trip-ends) Where:

X = Number of dwelling units

Attachment 2 3831 W. Stocker St

## MITIGATION MONITORING PROGRAM

Section 21081.6 of the Public Resources Code requires a Lead Agency to adopt a "reporting or monitoring program for the changes made to the project or conditions of project approval, adopted in order to mitigate or avoid significant effects on the environment" (Mitigation Monitoring Program, Section 15097 of the *CEQA Guidelines* provides additional direction on mitigation monitoring or reporting). This Mitigation Monitoring Program (MMP) has been prepared in compliance with the requirements of CEQA, Public Resources Code Section 21081.6, and Section 15097 of the CEQA Guidelines. The City of Los Angeles is the Lead Agency for this project.

A Mitigated Negative Declaration (MND) has been prepared to address the potential environmental impacts of the Project. Where appropriate, this environmental document identified Project design features, regulatory compliance measures, or recommended mitigation measures to avoid or to reduce potentially significant environmental impacts of the Proposed Project. This Mitigation Monitoring Program (MMP) is designed to monitor implementation of the mitigation measures identified for the Project.

The MMP is subject to review and approval by the City of Los Angeles as the Lead Agency as part of the approval process of the project, and adoption of project conditions. The required mitigation measures are listed and categorized by impact area, as identified in the MND.

The Project Applicant shall be responsible for implementing all mitigation measures, unless otherwise noted, and shall be obligated to provide documentation concerning implementation of the listed mitigation measures to the appropriate monitoring agency and the appropriate enforcement agency as provided for herein. All departments listed below are within the City of Los Angeles unless otherwise noted. The entity responsible for the implementation of all mitigation measures shall be the Project Applicant unless otherwise noted. As shown on the following pages, each required mitigation measure for the proposed Project is listed and categorized by impact area, with accompanying discussion of:

Enforcement Agency – the agency with the power to enforce the Mitigation Measure.

Monitoring Agency – the agency to which reports involving feasibility, compliance, implementation and development are made, or whom physically monitors the project for compliance with mitigation measures.

Monitoring Phase – the phase of the Project during which the Mitigation Measure shall be monitored.

- Pre-Construction, including the design phase
- Construction
- Pre-Operation
- Operation (Post-construction)

- Monitoring Frequency the frequency of which the Mitigation Measure shall be monitored.
- Action Indicating Compliance the action of which the Enforcement or Monitoring Agency indicates that compliance with the required Mitigation Measure has been implemented.

The MMP performance shall be monitored annually to determine the effectiveness of the measures implemented in any given year and reevaluate the mitigation needs for the upcoming year.

It is the intent of this MMP to:

Verify compliance of the required mitigation measures of the MND;

Provide a methodology to document implementation of required mitigation;

Provide a record and status of mitigation requirements;

Identify monitoring and enforcement agencies;

Establish and clarify administrative procedures for the clearance of mitigation measures;

Establish the frequency and duration of monitoring and reporting; and

Utilize the existing agency review processes' wherever feasible.

This MMP shall be in place throughout all phases of the proposed Project. The entity responsible for implementing each mitigation measure is set forth within the text of the mitigation measure. The entity responsible for implementing the mitigation shall also be obligated to provide certification, as identified below, to the appropriate monitoring agency and the appropriate enforcement agency that compliance with the required mitigation measure has been implemented.

After review and approval of the final MMP by the Lead Agency, minor changes and modifications to the MMP are permitted, but can only be made by the Applicant or its successor subject to the approval by the City of Los Angeles through a public hearing. The Lead Agency, in conjunction with any appropriate agencies or departments, will determine the adequacy of any proposed change or modification. The flexibility is necessary in light of the proto-typical nature of the MMP, and the need to protect the environment with a workable program. No changes will be permitted unless the MMP continues to satisfy the requirements of CEQA, as determined by the Lead Agency.

## MITIGATION MONITORING PROGRAM

## **Biology**

### IV-70 Tree Removal (Non-Protected Trees)

Environmental impacts from project implementation may result due to the loss of significant trees on the site. However, the potential impacts will be mitigated to a less than significant level by the following measures:

- Prior to the issuance of any permit, a plot plan shall be prepared indicating the location, size, type, and general condition of all existing trees on the site and within the adjacent public right(s)-of-way.
- All significant (8-inch or greater trunk diameter, or cumulative trunk diameter if multitrunked, as measured 54 inches above the ground) non-protected trees on the site proposed for removal shall be replaced at a 1:1 ratio with a minimum 24-inch box tree. Net, new trees, located within the parkway of the adjacent public right(s)-of-way, may be counted toward replacement tree requirements.
- Removal or planting of any tree in the public right-of-way requires approval of the Board of Public Works. Contact Urban Forestry Division at: 213-847-3077. All trees in the public right-of-way shall be provided per the current standards of the Urban Forestry Division the Department of Public Works, Bureau of Street Services.

Enforcement Agency: Board of Public Works Urban Forestry Division

Monitoring Agency: Board of Public Works Urban Forestry Division

Monitoring Phase: pre-construction

Monitoring Frequency: Once, at plan check, and once at field inspection

Action Indicating Compliance: Issuance of Certificate of Occupancy

## Transportation and Traffic

### **XVI-30** Transportation (Haul Route)

- The developer shall install appropriate traffic signs around the site to ensure pedestrian and vehicle safety.
- The applicant shall be limited to no more than two trucks at any given time within the site's staging area.
- There shall be no staging of hauling trucks on any streets adjacent to the project, unless specifically approved as a condition of an approved haul route.

- No hauling shall be done before 9 a.m. or after 3 p.m.
- Trucks shall be spaced so as to discourage a convoy effect.

On substandard hillside streets, only one hauling truck shall be allowed on the street at any time.

- A minimum of two flag persons are required. One flag person is required at the entrance to the project site and one flag person at the next intersection along the haul route.
- Truck crossing signs are required within 300 feet of the exit of the project site in each direction.
- The owner or contractor shall keep the construction area sufficiently dampened to control dust caused by grading and hauling, and at all times shall provide reasonable control of dust caused by wind.
- Loads shall be secured by trimming and watering or may be covered to prevent the spilling or blowing of the earth material.
- Trucks and loads are to be cleaned at the export site to prevent blowing dirt and spilling of loose earth.
- No person shall perform grading within areas designated "hillside" unless a copy of the permit is in the possession of a responsible person and available at the site for display upon request.
- A log documenting the dates of hauling and the number of trips (i.e. trucks) per day shall be available on the job site at all times.
- The applicant shall identify a construction manager and provide a telephone number for any inquiries or complaints from residents regarding construction activities. The telephone number shall be posted at the site readily visible to any interested party during site preparation, grading and construction.

**Enforcement Agency:** Los Angeles Department of Building and Safety, Los Angeles Department of Transportation

Monitoring Agency: Los Angeles Department of Building and Safety

Monitoring Phase: Construction

Monitoring Frequency: Ongoing during construction

Action Indicating Compliance: Issuance of Certificate of Occupancy or Land Use Permit

## **XVI-40 Safety Hazards**

Environmental impacts may result from project implementation due to hazards to safety from design features (e.g., sharp curves or dangerous intersections) or incompatible uses. However, the potential impacts can be mitigated to a less than significant level by the following measure:

- The developer shall install appropriate traffic signs around the site to ensure pedestrian and vehicle safety.
- The applicant shall submit a parking and driveway plan that incorporates design features that reduce accidents, to the Bureau of Engineering and the Department of Transportation for approval.

#### ENV-2015-780-MND

**Enforcement Agency:** Los Angeles Department of Building and Safety, Los Angeles Bureau of Engineering, Los Angeles Department of Transportation

Monitoring Agency: Los Angeles Department of Building and Safety

Monitoring Phase: Pre-Construction

Monitoring Frequency: Once, at plan check

Action Indicating Compliance: Issuance of building permit.

#### **XVI-50 Inadequate Emergency Access**

Environmental impacts may result from project implementation due to inadequate emergency access. However, these impacts can be mitigated to a less than significant level by the following measure:

• The applicant shall submit a parking and driveway plan to the Bureau of Engineering and the Department of Transportation for approval that provides code-required emergency access.

**Enforcement Agency:** Los Angeles Department of Building and Safety, Los Angeles Department of Engineering, Los Angeles Department of Transportation

Monitoring Agency: Los Angeles Department of Building and Safety

Monitoring Phase: Pre-Construction

Monitoring Frequency: Once, at plan check

Action Indicating Compliance: Issuance of building permit.

# XVI-60 Inadequate Emergency Access (Hillside Streets – Construction Activities)

- No parking shall be permitted on the street during Red Flag Days in compliance with the "Los Angeles Fire Department Red Flag No Parking" program.
- All demolition and construction materials shall be stored on-site and not within the public right-of-way during demolition, hauling, and construction operations.

Enforcement Agency: Los Angeles Department of Building and Safety

Monitoring Agency: Los Angeles Department of Building and Safety

Monitoring Phase: Operational

ENV-2015-780-MND

Monitoring Frequency: Ongoing

Action Indicating Compliance: None – Ongoing compliance required.

# Regulatory Compliance Measures

In addition to the Mitigation Measures required of the project, and any proposed Project Design Features, the applicant shall also adhere to any applicable Regulatory Compliance Measures required by law. Listed below is a list of often required Regulatory Compliance Measures. Please note that requirements are determined on a case by case basis, and these are an example of the most often required Regulatory Compliance Measures.

#### AESTHETICS

- Regulatory Compliance Measure RC-AE-1 (Hillside): Compliance with Baseline Hillside Ordinance. To ensure consistency with the Baseline Hillside Ordinance, the project shall comply with the City's Hillside Development Guidelines, including but not limited to setback requirements, residential floor area maximums, height limits, lot coverage and grading restrictions.
- Regulatory Compliance Measure RC-AE-2 (LA River): Compliance with provisions of the Los Angeles River Improvement Overlay District. The project shall comply with development regulations set forth in Section 13.17.F of the Los Angeles Municipal Code as applicable, including but not necessarily limited to, landscaping, screening/fencing, and exterior site lighting.
- Regulatory Compliance Measure RC-AE-3 (Vandalism): Compliance with provisions of the Los Angeles Building Code. The project shall comply with all applicable building code requirements, including the following:
  - Every building, structure, or portion thereof, shall be maintained in a safe and sanitary condition and good repair, and free from, debris, rubbish, garbage, trash, overgrown vegetation or other similar material, pursuant to Municipal Code Section 91.8104.
  - The exterior of all buildings and fences shall be free from graffiti when such graffiti is visible from a street or alley, pursuant to Municipal Code Section 91.8104.15.
- Regulatory Compliance Measure RC-AE-4 (Signage): Compliance with provisions of the Los Angeles Building Code. The project shall comply with the Los Angeles Municipal Code Section 91.6205, including on-site signage maximums and multiple temporary sign restrictions, as applicable.
- Regulatory Compliance Measure RC-AE-5 (Signage on Construction Barriers): Compliance with provisions of the Los Angeles Building Code. The project shall comply with the Los Angeles Municipal Code Section 91.6205, including but not limited to the following provisions:
  - The applicant shall affix or paint a plainly visible sign, on publically accessible portions of the construction barriers, with the following language: "POST NO BILLS".

- Such language shall appear at intervals of no less than 25 feet along the length of the publically accessible portions of the barrier.
- The applicant shall be responsible for maintaining the visibility of the required signage and for maintaining the construction barrier free and clear of any unauthorized signs within 48 hours of occurrence.

#### AIR QUALITY

- Regulatory Compliance Measure RC-AQ-1(Demolition, Grading and Construction Activities): Compliance with provisions of the SCAQMD District Rule 403. The project shall comply with all applicable standards of the Southern California Air Quality Management District, including the following provisions of District Rule 403:
  - All unpaved demolition and construction areas shall be wetted at least twice daily during excavation and construction, and temporary dust covers shall be used to reduce dust emissions and meet SCAQMD District Rule 403. Wetting could reduce fugitive dust by as much as 50 percent.
  - The construction area shall be kept sufficiently dampened to control dust caused by grading and hauling, and at all times provide reasonable control of dust caused by wind.
  - All clearing, earth moving, or excavation activities shall be discontinued during periods of high winds (i.e., greater than 15 mph), so as to prevent excessive amounts of dust.
  - All dirt/soil loads shall be secured by trimming, watering or other appropriate means to prevent spillage and dust.
  - All dirt/soil materials transported off-site shall be either sufficiently watered or securely covered to prevent excessive amount of dust.
  - General contractors shall maintain and operate construction equipment so as to minimize exhaust emissions.
  - Trucks having no current hauling activity shall not idle but be turned off.
- **Regulatory Compliance Measure RC-AQ-2:** In accordance with Sections 2485 in Title 13 of the California Code of Regulations, the idling of all diesel-fueled commercial vehicles (weighing over 10,000 pounds) during construction shall be limited to five minutes at any location.
- **Regulatory Compliance Measure RC-AQ-3:** In accordance with Section 93115 in Title 17 of the California Code of Regulations, operation of any stationary, dieselfueled, compression-ignition engines shall meet specified fuel and fuel additive requirements and emission standards.
- **Regulatory Compliance Measure RC-AQ-4:** The Project shall comply with South Coast Air Quality Management District Rule 1113 limiting the volatile organic compound content of architectural coatings.
- **Regulatory Compliance Measure RC-AQ-5:** The Project shall install odorreducing equipment in accordance with South Coast Air Quality Management District

Rule 1138.

- Regulatory Compliance Measure RC-AQ-6: New on-site facility nitrogen oxide emissions shall be minimized through the use of emission control measures (e.g., use of best available control technology for new combustion sources such as boilers and water heaters) as required by South Coast Air Quality Management District Regulation XIII, New Source Review.
- Regulatory Compliance Measure RC-AQ-7 (Spray Painting): Compliance with provisions of the SCAQMD District Rule 403. The project shall comply with all applicable rules of the Southern California Air Quality Management District, including the following:
  - All spray painting shall be conducted within an SCAQMD-approved spray paint booth featuring approved ventilation and air filtration system.
  - Prior to the issuance of a building permit, use of land, or change of use to permit spray painting, certification of compliance with SCAQMD air pollution regulations shall be submitted to the Department of Building and Safety.

#### BIOLOGY

- (Duplicate of WQ Measure) Regulatory Compliance Measure RC-WQ-5 (Alteration of a State or Federal Watercourse): The project shall comply with the applicable sections of the federal Clean Water Act (CWA) and California's Porter Cologne Water Quality Control Act (Porter Cologne). Prior to the issuance of any grading, use of land, or building permit which may affect an existing watercourse, the applicant shall consult with the following agencies and obtain all necessary permits and/or authorizations, to the satisfaction of the Department of Building and Safety. Compliance shall be determined through written communication from each jurisdictional agency, a copy of which shall be submitted to the Environmental Review case file for reference:
  - United States Army Corps of Engineers. The applicant shall obtain a Jurisdictional Determination (preliminary or approved), or a letter otherwise indicating that no permit is required. Contact: Aaron O. Allen, Chief - North Coast Branch, Regulatory Division, 805-585-2148.
  - State Water Resources Control Board. The applicant shall consult with the 401 Certification and Wetlands Unit and obtain all necessary permits and/or authorizations, or a letter otherwise indicating that no permit is required. Contact: 401 Certification and Wetlands Unit, Los Angeles Region, 320 W 4th Street, #200, Los Angeles, CA 90013, (213) 576-6600.
  - California Department of Fish and Wildlife. The applicant shall consult with the Lake and Streambed Alteration Agreement Program and obtain a Streambed Alteration Agreement, or a letter otherwise indicating that no permit is required. Contact: LSAA Program, 4949 Viewridge Avenue, San Diego, CA 92123, (858) 636-3160.

#### CULTURAL RESOURCES

- Regulatory Compliance Measure RC-CR-1 (Designated Historic-Cultural Resource): Compliance with United States Department of the Interior – National Park Service – Secretary of the Interior's Standards for the Treatment of Historic Properties. The project shall comply with the Secretary of the Interior's Standards for Historical Resources, including but not limited to the following measures:
  - Prior to the issuance of any permit, the project shall obtain clearance from the Department of Cultural Affairs for the proposed work.
  - A property shall be used for its historic purpose or be placed in a new use that requires minimal change to the defining characteristics of the building and its site and environment.
  - The historic character of a property shall be retained and preserved. The removal of historic material or alteration of features and spaces shall be avoided.
  - Each property shall be recognized as a physical record of its time, place and use. Changes that create a false sense of historical development, such as adding conjectural features or elements from other buildings, shall not be undertaken.
  - Most properties change over time; those changes that have acquired significance in their own right shall be retained and preserved.
- Regulatory Compliance Measure RC-CR-2 (Archaeological): If archaeological resources are discovered during excavation, grading, or construction activities, work shall cease in the area of the find until a qualified archaeologist has evaluated the find in accordance with federal, State, and local guidelines, including those set forth in California Public Resources Code Section 21083.2. Personnel of the proposed Modified Project shall not collect or move any archaeological materials and associated materials. Construction activity may continue unimpeded on other portions of the Project site. The found deposits would be treated in accordance with federal, State, and local guidelines, including those set forth in California Public Resources 21083.2.
  - Distinctive features, finishes and construction techniques or examples of skilled craftsmanship which characterize an historic property shall be preserved.
  - Deteriorated historic features shall be repaired rather than replaced. Where the severity if deterioration requires replacement of a distinctive historic feature, the new feature shall match the old in design, color, texture, and other visual qualities, and where possible, materials. Replacement of missing features shall be substantiated by documentary, physical, or pictorial evidence.
  - Chemical or physical treatments, such as sandblasting, that cause damage to historic materials shall not be used. The surface cleaning of structures, if appropriate, shall be undertaken using the gentlest means possible.
  - Significant archaeological resources affected by a project shall be protected and preserved. If such resources must be disturbed, mitigation measures shall be undertaken.

- New additions, exterior alterations, or related new construction shall not destroy historic materials that characterize the property. The new work shall be differentiated from the old and shall be compatible with the massing, size, scale, and architectural features to protect the historic integrity of the property and its environment.
- New additions and adjacent or related new construction shall be undertaken in such a manner that if removed in the future, the essential form and integrity of the historic property and its environment would be unimpaired.
- Regulatory Compliance Measure RC-CR-3 (Paleontological): If paleontological resources are discovered during excavation, grading, or construction, the City of Los Angeles Department of Building and Safety shall be notified immediately, and all work shall cease in the area of the find until a qualified paleontologist evaluates the find. Construction activity may continue unimpeded on other portions of the Project site. The paleontologist shall determine the location, the time frame, and the extent to which any monitoring of earthmoving activities shall be required. The found deposits would be treated in accordance with federal, State, and local guidelines, including those set forth in California Public Resources Code Section 21083.2.
- Regulatory Compliance Measure CR-4 (Human Remains): If human remains are encountered unexpectedly during construction demolition and/or grading activities, State Health and Safety Code Section 7050.5 requires that no further disturbance shall occur until the County Coroner has made the necessary findings as to origin and disposition pursuant to California Public Resources Code (PRC) Section 5097.98. In the event that human remains are discovered during excavation activities, the following procedure shall be observed:
  - Stop immediately and contact the County Coroner:

1104 N. Mission Road

Los Angeles, CA 90033

323-343-0512 (8 a.m. to 5 p.m. Monday through Friday) or

323-343-0714 (After Hours, Saturday, Sunday, and Holidays)

If the remains are determined to be of Native American descent, the Coroner has 24 hours to notify the Native American Heritage Commission (NAHC).

- The NAHC will immediately notify the person it believes to be the most likely descendent of the deceased Native American.
- The most likely descendent has 48 hours to make recommendations to the owner, or representative, for the treatment or disposition, with proper dignity, of the human remains and grave goods.
- If the owner does not accept the descendant's recommendations, the owner or the descendent may request mediation by the NAHC.

#### GEOLOGY AND SOILS

- Regulatory Compliance Measure RC-GEO-1 (Seismic): The design and construction of the project shall conform to the California Building Code seismic standards as approved by the Department of Building and Safety.
- Regulatory Compliance Measure RC-GEO-2 (Hillside Grading Area): The grading plan shall conform with the City's Landform Grading Manual guidelines, subject to approval by the Advisory Agency and the Department of Building and Safety's Grading Division. Appropriate erosion control and drainage devices shall be provided to the satisfaction of the Building and Safety Department. These measures include interceptor terraces, berms, vee-channels, and inlet and outlet structures, as specified by Section 91.7013 of the Building Code, including planting fast-growing annual and perennial grasses in areas where construction is not immediately planned.
- Regulatory Compliance Measure RC-GEO-3 (Landslide Area): Prior to the issuance of grading or building permits, the applicant shall submit a geotechnical report, prepared by a registered civil engineer or certified engineering geologist, to the Department of Building and Safety, for review and approval. The geotechnical report shall assess potential consequences of any landslide and soil displacement, estimation of settlement, lateral movement or reduction in foundation soil-bearing capacity, and discuss mitigation measures that may include building design consideration. Building design considerations shall include, but are not limited to:
  - o ground stabilization
  - selection of appropriate foundation type and depths
  - selection of appropriate structural systems to accommodate anticipated displacements or any combination of these measures

The project shall comply with the conditions contained within the Department of Building and Safety's Geology and Soils Report Approval Letter for the proposed project, and as it may be subsequently amended or modified.

- Regulatory Compliance Measure RC-GEO-4 (Liquefaction Area): The project shall comply with the Uniform Building Code Chapter 18. Division1 Section 1804.5 Liquefaction Potential and Soil Strength Loss. Prior to the issuance of grading or building permits, the applicant shall submit a geotechnical report, prepared by a registered civil engineer or certified engineering geologist, to the Department of Building and Safety, for review and approval. The geotechnical report shall assess potential consequences of any liquefaction and soil strength loss, estimation of settlement, lateral movement or reduction in foundation soil-bearing capacity, and discuss mitigation measures that may include building design
  - consideration. Building design considerations shall include, but are not limited to:
    - ground stabilization
    - selection of appropriate foundation type and depths
    - selection of appropriate structural systems to accommodate anticipated displacements or any combination of these measures.

The project shall comply with the conditions contained within the Department of Building and Safety's Geology and Soils Report Approval Letter for the proposed project, and as it may be subsequently amended or modified.

- Regulatory Compliance Measure RC-GEO-5 (Subsidence Area): Prior to the issuance of building or grading permits, the applicant shall submit a geotechnical report prepared by a registered civil engineer or certified engineering geologist to the written satisfaction of the Department of Building and Safety. The geotechnical report shall assess potential consequences of any subsidence and soil strength loss, estimation of settlement, lateral movement or reduction in foundation soil-bearing capacity, and discuss mitigation measures that may include building design consideration. Building design considerations shall include, but are not limited to: ground stabilization, selection of appropriate foundation type and depths, selection of appropriate structural systems to accommodate anticipated displacements or any combination of these measures. The project shall comply with the conditions contained within the Department of Building and Safety's Geology and Soils Report Approval Letter for the proposed project, and as it may be subsequently amended or modified.
- Regulatory Compliance Measure RC-GEO-6 (Expansive Soils Area): Prior to the issuance of grading or building permits, the applicant shall submit a geotechnical report, prepared by a registered civil engineer or certified engineering geologist, to the Department of Building and Safety, for review and approval. The geotechnical report shall assess potential consequences of any soil expansion and soil strength loss, estimation of settlement, lateral movement or reduction in foundation soil-bearing capacity, and discuss mitigation measures that may include building design consideration. Building design considerations shall include, but are not limited to: ground stabilization, selection of appropriate foundation type and depths, selection of appropriate structural systems to accommodate anticipated displacements or any combination of these measures. The project shall comply with the conditions contained within the Department of Building and Safety's Geology and Soils Report Approval Letter for the proposed project, and as it may be subsequently amended or modified.
- Regulatory Compliance Measure RC-GHG-1 (Green Building Code): In accordance with the City of Los Angeles Green Building Code (Chapter IX, Article 9, of the Los Angeles Municipal Code), the Project shall comply with all applicable mandatory provisions of the 2013 Los Angeles Green Code and as it may be subsequently amended or modified.

#### HAZARDS AND HAZARDOUS MATERIALS

- Regulatory Compliance Measure RC-HAZ-1: Explosion/Release (Existing Toxic/Hazardous Construction Materials)
  - (Asbestos) Prior to the issuance of any permit for the demolition or alteration of the existing structure(s), the applicant shall provide a letter to the Department of Building and Safety from a qualified asbestos abatement

consultant indicating that no Asbestos-Containing Materials (ACM) are present in the building. If ACMs are found to be present, it will need to be abated in compliance with the South Coast Air Quality Management District's Rule 1403 as well as all other applicable State and Federal rules and regulations.

- (Lead Paint) Prior to issuance of any permit for the demolition or alteration of the existing structure(s), a lead-based paint survey shall be performed to the written satisfaction of the Department of Building and Safety. Should leadbased paint materials be identified, standard handling and disposal practices shall be implemented pursuant to OSHA regulations.
- (Polychlorinated Biphenyl Commercial and Industrial Buildings) Prior to issuance of a demolition permit, a polychlorinated biphenyl (PCB) abatement contractor shall conduct a survey of the project site to identify and assist with compliance with applicable state and federal rules and regulation governing PCB removal and disposal.
- Regulatory Compliance Measure RC-HAZ-2: Explosion/Release (Methane Zone): As the Project Site is within a methane zone, prior to the issuance of a building permit, the Site shall be independently analyzed by a qualified engineer, as defined in Ordinance No. 175,790 and Section 91.7102 of the LAMC, hired by the Project Applicant. The engineer shall investigate and design a methane mitigation system in compliance with the LADBS Methane Mitigation Standards for the appropriate Site Design Level which will prevent or retard potential methane gas seepage into the building. The Applicant shall implement the engineer's design recommendations subject to DOGGR, LADBS and LAFD plan review and approval.
- Regulatory Compliance Measure RC-HAZ-3: Explosion/Release (Soil Gases): During subsurface excavation activities, including borings, trenching and grading, OSHA worker safety measures shall be implemented as required to preclude any exposure of workers to unsafe levels of soil-gases, including, but not limited to, methane.
- Regulatory Compliance Measure RC-HAZ-4 Listed Sites (Removal of Underground Storage Tanks): Underground Storage Tanks shall be decommissioned or removed as determined by the Los Angeles City Fire Department Underground Storage Tank Division. If any contamination is found, further remediation measures shall be developed with the assistance of the Los Angeles City Fire Department and other appropriate State agencies. Prior to issuance of a use of land or building permit, a letter certifying that remediation is complete from the appropriate agency (Department of Toxic Substance Control or the Regional Water Quality Control Board) shall be submitted to the decision maker.
- **Regulatory Compliance Measure RC-HAZ-5 (Hazardous Materials Site):** Prior to the issuance of any use of land, grading, or building permit, the applicant shall obtain a sign-off from the Fire Department indicating that all on-site hazardous materials, including contamination of the soil and groundwater, have been suitably remediated,

or that the proposed project will not impede proposed or on-going remediation measures.

#### HYDROLOGY AND WATER QUALITY

- Regulatory Compliance Measure RC-WQ-1: National Pollutant Discharge Elimination System General Permit. Prior to issuance of a grading permit, the Applicant shall obtain coverage under the State Water Resources Control Board National Pollutant Discharge Elimination System General Permit for Storm Water Discharges Associated with Construction and Land Disturbance Activities (Order No. 2009-0009-DWQ, National Pollutant Discharge Elimination System No. CAS000002) (Construction General Permit) for Phase 1 of the proposed Modified Project. The Applicant shall provide the Waste Discharge Identification Number to the City of Los Angeles to demonstrate proof of coverage under the Construction General Permit. A Storm Water Pollution Prevention Plan shall be prepared and implemented for the proposed Modified Project in compliance with the requirements of the Construction General Permit. The Storm Water Pollution Prevention Plan shall identify construction Best Management Practices to be implemented to ensure that the potential for soil erosion and sedimentation is minimized and to control the discharge of pollutants in stormwater runoff as a result of construction activities.
- Regulatory Compliance Measure RC-WQ-2: Dewatering. If required, any dewatering activities during construction shall comply with the requirements of the Waste Discharge Requirements for Discharges of Groundwater from Construction and Project Dewatering to Surface Waters in Coastal Watersheds of Los Angeles and Ventura Counties (Order No. R4-2008-0032, National Pollutant Discharge Elimination System No. CAG994004) or subsequent permit. This will include submission of a Notice of Intent for coverage under the permit to the Los Angeles Regional Water Quality Control Board at least 45 days prior to the start of dewatering and compliance with all applicable provisions in the permit, including water sampling, analysis, and reporting of dewatering-related discharges.
- Regulatory Compliance Measure RC-WQ-3: Low Impact Development Plan. Prior to issuance of grading permits, the Applicant shall submit a Low Impact Development Plan and/or Standard Urban Stormwater Mitigation Plan to the City of Los Angeles Bureau of Sanitation Watershed Protection Division for review and approval. The Low Impact Development Plan and/or Standard Urban Stormwater Mitigation Plan shall be prepared consistent with the requirements of the Development Best Management Practices Handbook.
- Regulatory Compliance Measure RC-WQ-4: Development Best Management Practices. The Best Management Practices shall be designed to retain or treat the runoff from a storm event producing 0.75 inch of rainfall in a 24-hour period, in accordance with the Development Best Management Practices Handbook Part B Planning Activities. A signed certificate from a licensed civil engineer or licensed architect confirming that the proposed Best Management Practices meet this numerical threshold standard shall be provided.

- Regulatory Compliance Measure RC-WQ-5 (Alteration of a State or Federal Watercourse): The project shall comply with the applicable sections of the federal Clean Water Act (CWA) and California's Porter Cologne Water Quality Control Act (Porter Cologne). Prior to the issuance of any grading, use of land, or building permit which may affect an existing watercourse, the applicant shall consult with the following agencies and obtain all necessary permits and/or authorizations, to the satisfaction of the Department of Building and Safety. Compliance shall be determined through written communication from each jurisdictional agency, a copy of which shall be submitted to the Environmental Review case file for reference:
  - United States Army Corps of Engineers. The applicant shall obtain a Jurisdictional Determination (preliminary or approved), or a letter otherwise indicating that no permit is required. Contact: Aaron O. Allen, Chief - North Coast Branch, Regulatory Division, 805-585-2148.
  - State Water Resources Control Board. The applicant shall consult with the 401 Certification and Wetlands Unit and obtain all necessary permits and/or authorizations, or a letter otherwise indicating that no permit is required. Contact: 401 Certification and Wetlands Unit, Los Angeles Region, 320 W 4th Street, #200, Los Angeles, CA 90013, (213) 576-6600.
  - California Department of Fish and Wildlife. The applicant shall consult with the Lake and Streambed Alteration Agreement Program and obtain a Streambed Alteration Agreement, or a letter otherwise indicating that no permit is required. Contact: LSAA Program, 4949 Viewridge Avenue, San Diego, CA 92123, (858) 636-3160.
- Regulatory Compliance Measure RC-WQ-6 (Flooding/Tidal Waves): The project shall comply with the requirements of the Flood Hazard Management Specific Plan, Ordinance No. 172081 effective 7/3/98.

#### LAND USE AND PLANNING

• **Regulatory Compliance Measure RC-LU-1 (Slope Density):** The project shall not exceed the maximum density permitted in Hillside Areas, as calculated by the formula set forth in Los Angeles Municipal Code Section 17.05-C (for tracts) or 17.50-E (for parcel maps).

#### NOISE

• Regulatory Compliance Measure RC-NO-1 (Demolition, Grading, and Construction Activities): The project shall comply with the City of Los Angeles Noise Ordinance No. 144,331 and 161,574, and any subsequent ordinances, which prohibit the emission or creation of noise beyond certain levels at adjacent uses unless technically infeasible.

#### ENV-2015-780-MND

#### **POPULATION AND HOUSING**

- New Regulatory Compliance Measure RC-PH-1 (Tenant Displacement):
  - Apartment Converted to Condominium Prior to final map recordation, and pursuant to the provisions of Section 12.95.2-G and 47.06 of the Los Angeles Municipal Code (LAMC), a tenant relocation plan shall be submitted to the Los Angeles Housing Department for review and approval.
  - Apartment Demolition Prior to the issuance of a demolition permit, and pursuant to the provisions of Section 47.07 of the Los Angeles Municipal Code, a tenant relocation plan shall be submitted to the Los Angeles Housing Department for review and approval.
  - Mobile Home Park Closure or Conversion to Different Use Prior to the issuance of any permit or recordation, and pursuant to the provisions of Section 47.08 and 47.09 of the Los Angeles Municipal Code, a tenant relocation plan and mobile home park closure impact report shall be submitted to the Los Angeles Housing Department for review and approval.

#### PUBLIC SERVICES

#### Schools

• Regulatory Compliance Measure RC-PS-1 (Payment of School Development Fee) Prior to issuance of a building permit, the General Manager of the City of Los Angeles, Department of Building and Safety, or designee, shall ensure that the Applicant has paid all applicable school facility development fees in accordance with California Government Code Section 65995.

#### Parks

- Regulatory Compliance Measure RC-PS-2 (Increased Demand For Parks Or Recreational Facilities):
  - (Subdivision) Pursuant to Section 17.12-A or 17.58 of the Los Angeles Municipal Code, the applicant shall pay the applicable Quimby fees for the construction of dwelling units.
  - (Apartments) Pursuant to Section 21.10 of the Los Angeles Municipal Code, the applicant shall pay the Dwelling Unit Construction Tax for construction of apartment buildings.
- Regulatory Compliance Measure RC-PS-3 (Increase Demand For Parks Or Recreational Facilities – Zone Change) Pursuant to Section 12.33 of the Los Angeles Municipal Code, the applicant shall pay the applicable fees for the construction of dwelling units.

#### RECREATION

See RC measures above under Parks.

#### TRANSPORTATION AND TRAFFIC

Regulatory Compliance Measure RC-TT-1 (Increased Vehicle Trips/Congestion

 West Side Traffic Fee)
 Prior to issuance of a Building Permit, the applicant shall
 pay a traffic impact fee to the City, based on the requirements of the West Los
 Angeles Traffic Improvement and Mitigation Specific Plan (WLA TIMP).

#### PUBLIC UTILITIES AND SERVICE SYSTEMS

#### Water Supply

- **Regulatory Compliance Measure RC-WS-1 (Fire Water Flow)** The Project Applicant shall consult with the LADBS and LAFD to determine fire flow requirements for the Proposed Project, and will contact a Water Service Representative at the LADWP to order a SAR. This system hydraulic analysis will determine if existing LADWP water supply facilities can provide the proposed fire flow requirements of the Project. If water main or infrastructure upgrades are required, the Applicant would pay for such upgrades, which would be constructed by either the Applicant or LADWP.
- **Regulatory Compliance Measure RC-WS-2 (Green Building Code):** The Project shall implement all applicable mandatory measures within the LA Green Building Code that would have the effect of reducing the Project's water use.
- Regulatory Compliance Measure RC-WS-3 (New Carwash): The applicant shall incorporate a water recycling system to the satisfaction of the Department of Building and Safety.
- Regulatory Compliance Measure RC-WS-4 (Landscape) The Project shall comply with Ordinance No. 170,978 (Water Management Ordinance), which imposes numerous water conservation measures in landscape, installation, and maintenance (e.g., use drip irrigation and soak hoses in lieu of sprinklers to lower the amount of water lost to evaporation and overspray, set automatic sprinkler systems to irrigate during the early morning or evening hours to minimize water loss due to evaporation, and water less in the cooler months and during the rainy season).

#### Energy

• **Regulatory Compliance Measure RC-EN-1(Green Building Code):** The Project shall implement all applicable mandatory measures within the LA Green Building Code that would have the effect of reducing the Project's energy use.

#### Solid Waste

Regulatory Compliance Measure RC-SW-1 (Designated Recycling Area) In
 compliance with Los Angeles Municipal Code, the proposed Modified Project shall

provide readily accessible areas that serve the entire building and are identified for the depositing, storage, and collection of nonhazardous materials for recycling, including (at a minimum) paper, corrugated cardboard, glass, plastics, and metals.

- Regulatory Compliance Measure RC-SW-2 (Construction Waste Recycling) In order to meet the diversion goals of the California Integrated Waste Management Act and the City of Los Angeles, which will total 70 percent by 2013, the Applicant shall salvage and recycle construction and demolition materials to ensure that a minimum of 70 percent of construction-related solid waste that can be recycled is diverted from the waste stream to be landfilled. Solid waste diversion would be accomplished though the on-site separation of materials and/or by contracting with a solid waste disposal facility that can guarantee a minimum diversion rate of 70 percent. In compliance with the Los Angeles Municipal Code, the General Contractor shall utilize solid waste haulers, contractors, and recyclers who have obtained an Assembly Bill (AB) 939 Compliance Permit from the City of Los Angeles Bureau of Sanitation.
- Regulatory Compliance Measure RC-SW-3 (Commercial/Multifamily Mandatory Recycling) In compliance with AB341, recycling bins shall be provided at appropriate locations to promote recycling of paper, metal, glass and other recyclable material. These bins shall be emptied and recycled accordingly as a part of the Proposed Project's regular solid waste disposal program. The Project Applicant shall only contract for waste disposal services with a company that recycles solid waste in compliance with AB341.