

## Slauson Corridor Transit Neighborhood Plan (TNP)

#### Concepts Webinar Wednesday, May 20, 2020

LOS ANGELES CITY PLANNING



Steven Katigbak City Planner Andrew Pasillas Planning Assistant

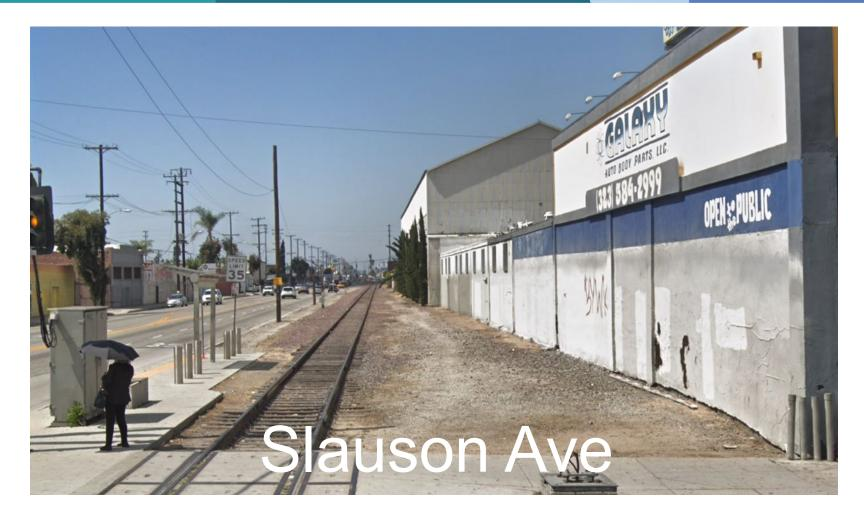



# **Today's Presentation**

 Background
 Study Area
 Goals of the TNP & Previous Outreach  Proposed Concepts
 Other Related Efforts
 Next Steps & Future Outreach

# Background

#### Los Angeles City Planning







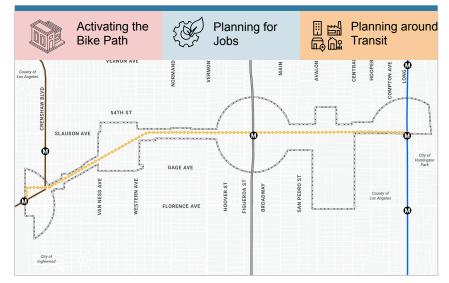




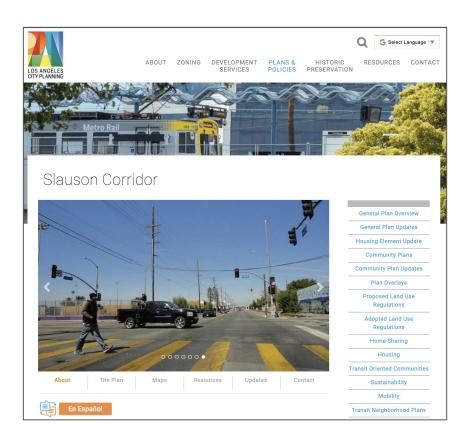
https://www.metro.net/projects/r2r



#### Slauson Corridor Transit Neighborhood Plan

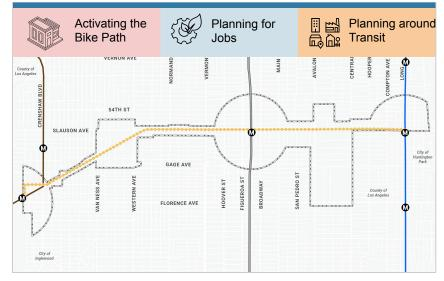


https://planning4la.org/slauson-corridor-tnp







#### Slauson Corridor Transit Neighborhood Plan




#### https://planning4la.org/slauson-corridor-tnp

## **Recently Updated Community Plans**



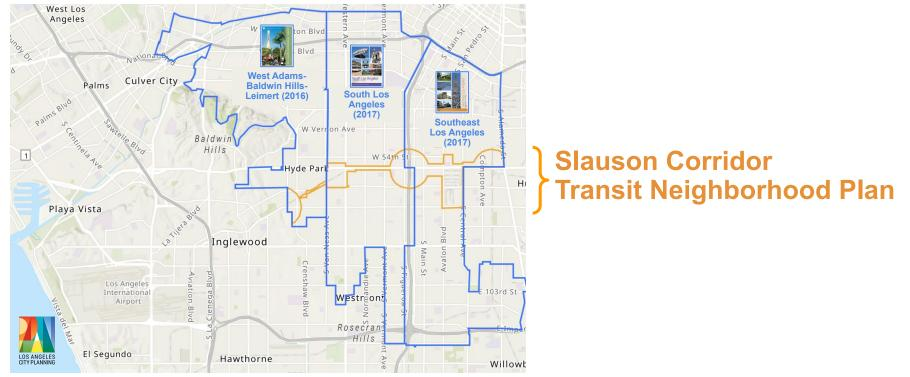


West Adams-Baldwin Hills-Leimert (2016) South Los Angeles (2017)



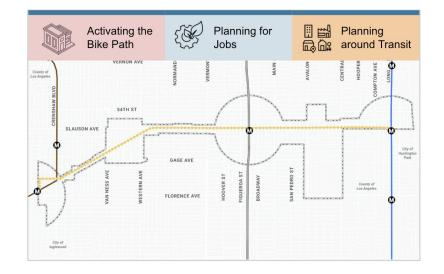
Southeast Los Angeles (2017)

#### **Recently Updated Community Plans**



## **Technical Changes**

- Community Plan Implementation Overlays (CPIO) Amendments
   New objective design guidelines
- Zone Changes
  - Updated Zoning System
- General Plan Amendments
  - Updated General Plan Land Use designations



# Study Area



~6 miles



Crenshaw/ LAX Line J Line (Silver Line)







16

# Goals of the TNP & Previous Outreach

## Goals of the Slauson TNP



## Activating the Bike Path







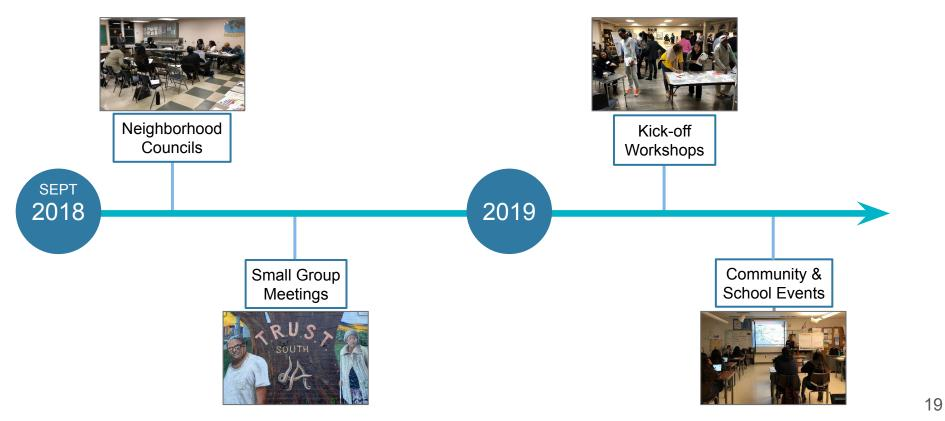
Plan for a Healthy Los Angeles



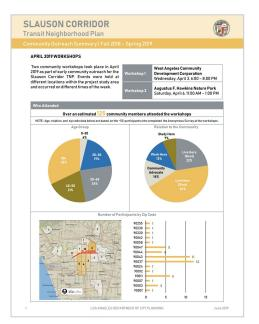
Planning around Transit

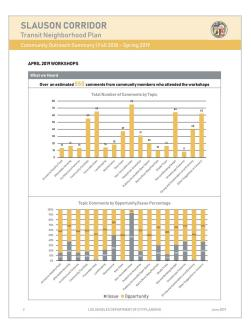


#### Public Outreach



## Summary of What We Heard





	orhood Plan ch Summary   Fall 2018 – S		
		spring 2017	
APRIL 2019 WORKS	SHOPS		
Legend:	<ul> <li>Opportunity</li> </ul>		<ul> <li>Issue</li> </ul>
Community Faciliti			Total Comments:
services and     Not enough a     Community I	persons with disabilities need new or programming occessible community facilities that acilities are not accessible via bus a w schools being developed and shou	serve youth, seniors, pe nd rail	rsons with disabilities
Favorable Uses			Total Comments:
Additional hi     Support exis     Future uses     Proserve the     Take advant.     Stationary at     Provide advant.     Stationary at     Provide provide advant.     Support sust     Need new hi     Demolition o	nunfacturing uses that support local hyperbill preservation and food industries thing and new small (local businesses about be of high quality and be both historic character of the communit upg of wristing building stock through public at o wondors: histogeneric strategies and historic character through public at o wondors: histogeneric strategies and hyperbilling and hyperb	thy uses that support to and startups that encor family- and community and recognize its unique le spaces for vendors -private partnerships o e increase in availability th a mix of retail, restau sport community housir	ical employment urage community ownership -oriented ue history r incentivizing local businesse -of community resources rants, office, and housing
Landscaping			Total Comments:
<ul> <li>Landscaping renewable, c</li> <li>Landscaping canopy, play</li> <li>Existing built</li> </ul>	If landscaping and greenery in all fut should be ecologically sound and pr frought tolerant should support community needs for grounds dings lack sufficient landscaping and e pavement is not sustainable	romote sustainability – e or open and green space	storm water capture, solar.
Maintenance			Total Comments:
upkeep, tras Regular side Murals are a Buildings are	ing development could benefit from i h removal, street cleaning walk and curb repair, and removal o valuable community asset and need e raggedy in appearance and unmain ed railroad track and surrounding si- niture	f buckling trees to ensur protection from vandal tained – broken window	re public safety and accessibili ism vs. deteriorating paint, graffiti

Available in English and Spanish on: <u>https://planning4la.org/slauson-corridor-tnp</u>

## What We Heard



- Prioritize both development of new and preservation of existing affordable housing.
- Support for anti-displacement policies and preservation of rent-stabilized housing.

#### Affordable Housing Tools



• Affordable Housing Linkage Fee

• Affordable Housing Incentive Programs

## Affordable Housing Tools



• Affordable Housing Linkage Fee

• Affordable Housing Incentive Programs

Community Plan Implementation Overlays (CPIO)

#### Affordable Housing Tools



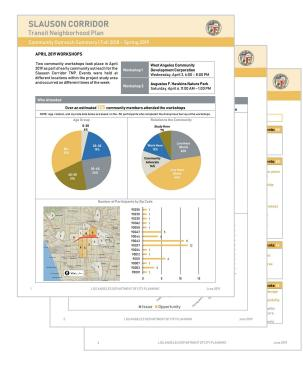
CA Senate Bill 330
 Right of Return

• CAAssembly Bill 1763 100% Affordable Housing Projects

24

# **Proposed Concepts**

#### What We Heard x Goals of the TNP





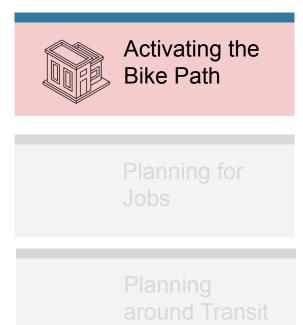


Planning for Jobs

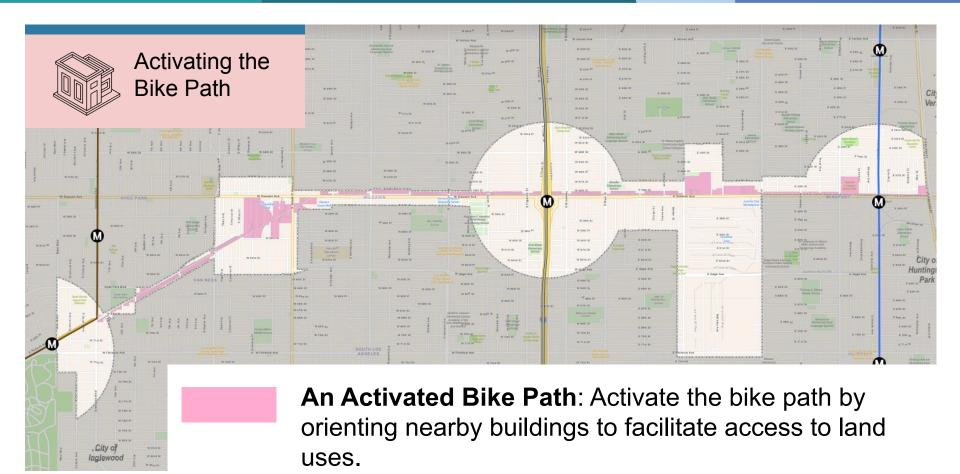


Planning around Transit

## What We Heard



- Mix of community-oriented uses and building styles; discourage blank walls
- Enhance pedestrian connectivity to neighborhoods
- Public space that connects buildings to the bike path



## **Existing Conditions**



Activating the Bike Path

#### Planning for Jobs

Planning around Transit



## **Concept Illustration**



#### Planning for Jobs

Planning around Transit

#### An Activated Bike Path



EXAMPLE ONLY, NOT A REAL OR PROPOSED BUILDING(S).

## **Concept Illustration**



Activating the Bike Path

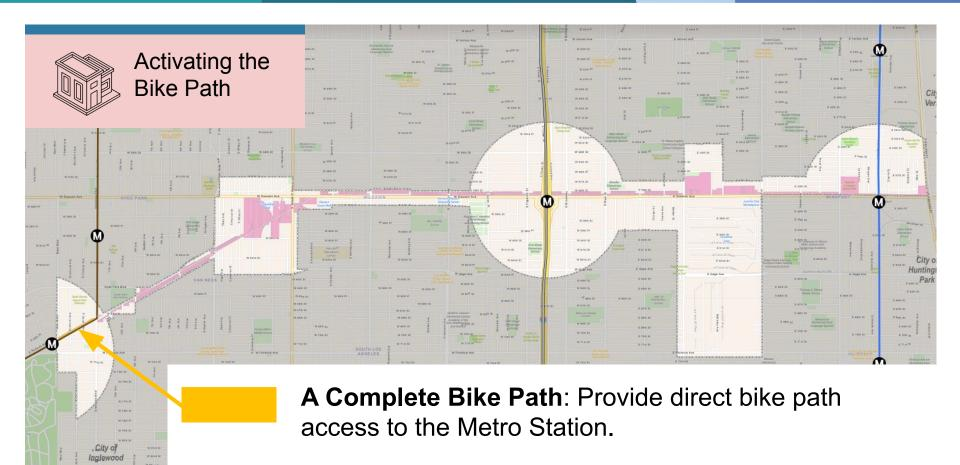
Planning for Jobs

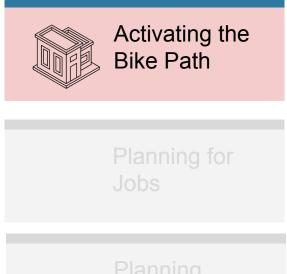
Planning around Transif

#### An Activated Bike Path



EXAMPLE ONLY, NOT A REAL OR PROPOSED BUILDING(S).





#### Planning around Transit

Fairview Heights Station

#### **Planned Bike Path Alignment**





Fairview Heights Station

#### Ideal Bike Path Alignment



## **Existing Conditions**



Activating the Bike Path

#### Planning for Jobs

Planning around Transit



## **Concept Illustration**



Planning for Jobs

Planning around Transit

#### A Complete Bike Path



EXAMPLE ONLY, NOT A REAL OR PROPOSED BUILDING(S).

## What We Heard

Activating the Bike Path

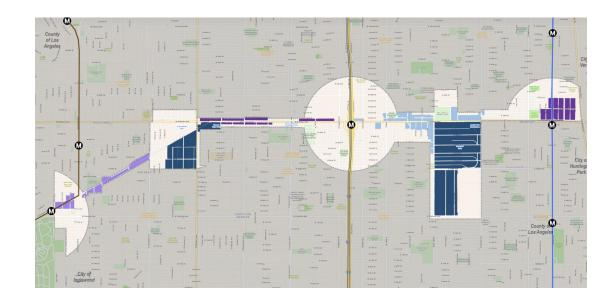


- Encourage sustainable and cleaner uses.
- Encourage emerging industries that foster local business and workforce.
- Deter incompatible uses that are over concentrated and threaten public health.

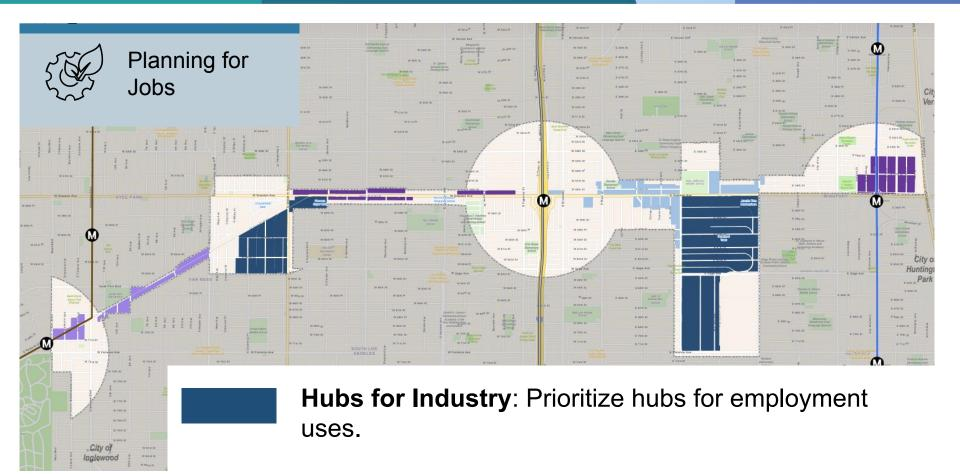
## **Concept Map**

# Activating the Bike Path





#### Los Angeles City Planning



## **Existing Conditions**

#### Activating the Bike Path





Activating the Bike Path

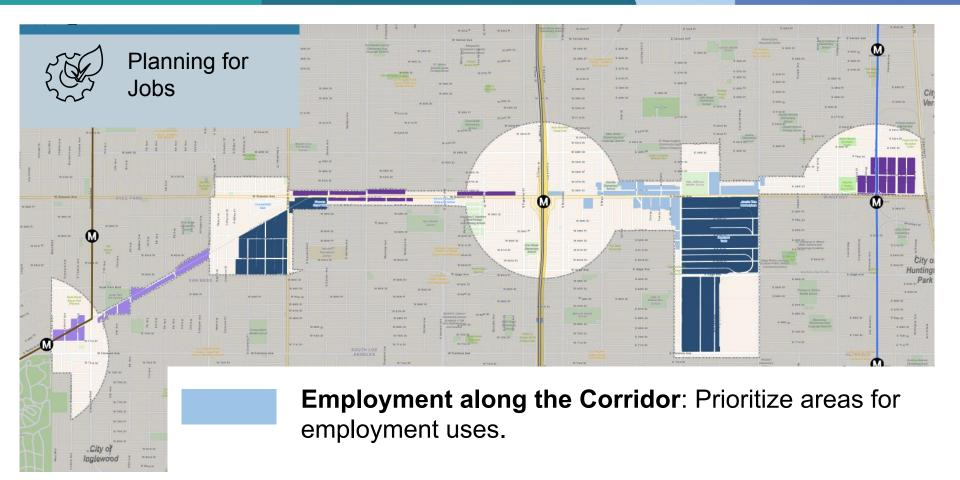


Planning around Transif

#### Hubs for Industry



#### Los Angeles City Planning

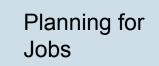


## Employment along the Corridor



EXAMPLE ONLY, NOT A REAL OR PROPOSED BUILDING(S).

Activating the Bike Path



#### Los Angeles City Planning



light industrial and commercial uses, as well as residential uses.



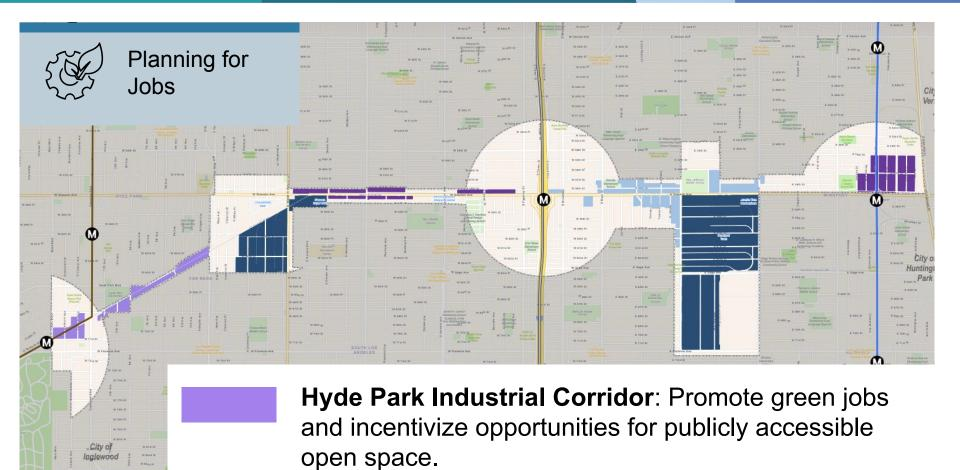


Planning around Transit

#### Hybrid Industrial



#### Los Angeles City Planning



alewood

46





Planning around Transit

#### Hyde Park Industrial Corridor



## What We Heard

Activating the Bike Path

Planning for Jobs



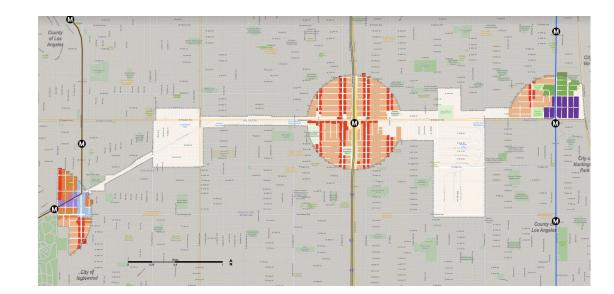
- Concentrate multifamily and mixed-use near transit and commercial corridors
- Balanced access to housing and jobs where residential and industrial land use co-exist.
- Ensure compatibility with the existing neighborhood character.

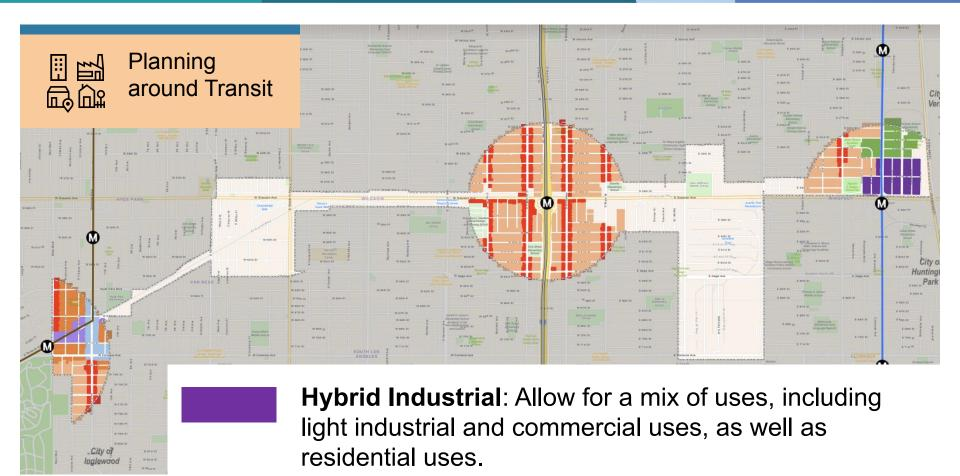
## **Concept Map**

# Activating the Bike Path

Planning foi Jobs





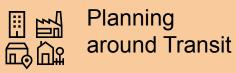


50

## **Existing Conditions**

#### Activating the Bike Path

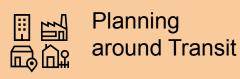
Planning for Jobs





#### Activating the Bike Path

#### Planning for Jobs

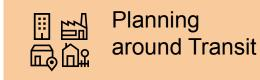


## Hybrid Industrial



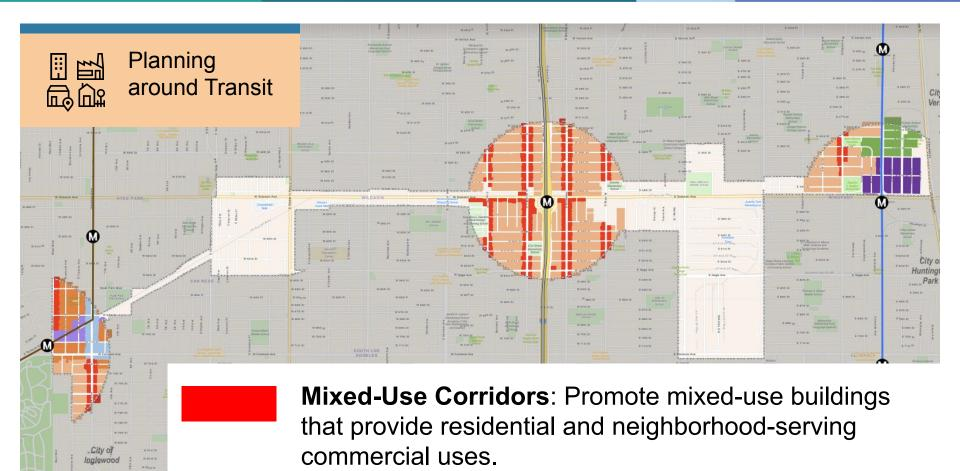
Activating the Bike Path

Planning for Jobs



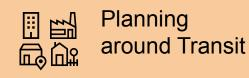
### Hybrid Industrial





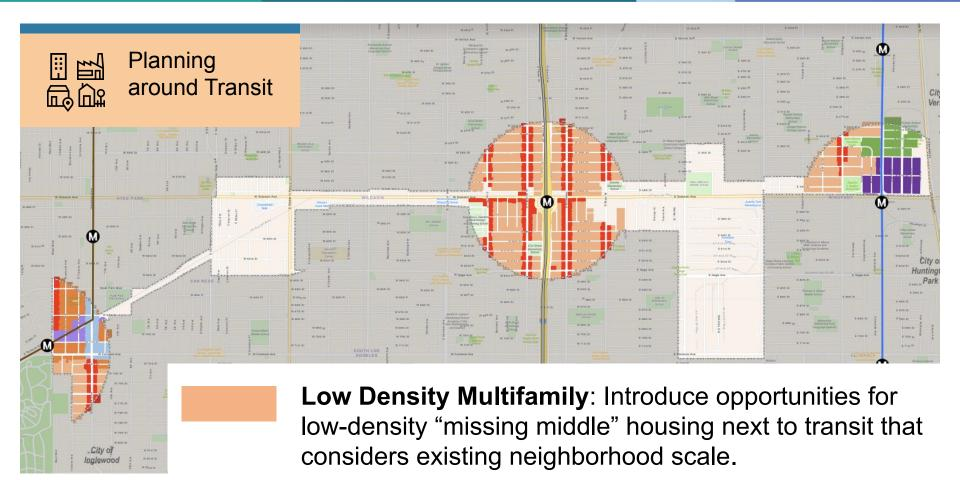
Activating the Bike Path

Planning for Jobs



#### Mixed-Use Corridors





#### Activating the Bike Path

Planning for Jobs

Planning around Transit

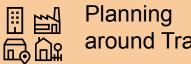
## Low-Density Multifamily



## Low-Density Multifamily



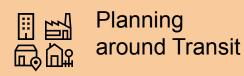
#### EXAMPLE ONLY, NOT A REAL OR PROPOSED BUILDING(S).



around Transit

#### Activating the Bike Path

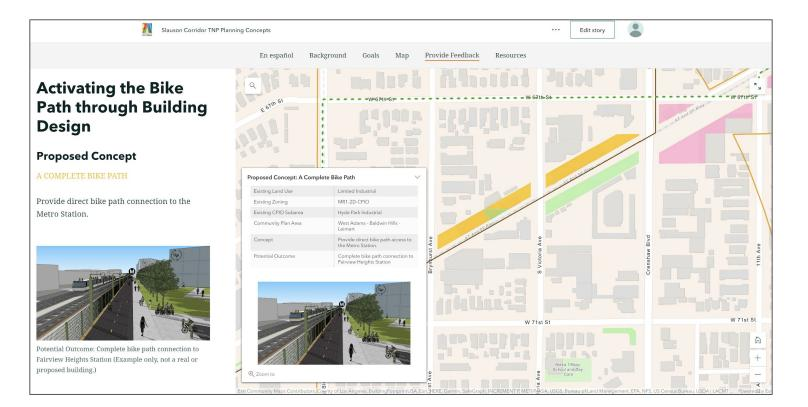
#### Planning for Jobs



Low-Density Multifamily



## Story Map



60

# **Other Related Efforts**

## South LA Climate Commons







BROTHERHOOD















## South LA Climate Commons



## South LA Climate Commons Interest Form

The South LA Climate Commons Collaborative Process is a year long participatory planning process of cooperative decision making towards collective ownership, equitable resources allocations, a sustainable environment and economic practice in the Slauson Corridor. Community organizations and residents are embarking on a year long process to create a proposal that brings the voices of the local community around the Slauson Corridor to ensure that there is a targeted investment in South LA that will create transformative change.

Organizations involved in this process include: Brotherhood Crusade, LA Neighborhood Land Trust, SAJE, SCOPE, SLATE-Z, & TRUST SOUTH LA.

To stay engaged with work we are doing please fill out this interest form!



## LA County Dept of Regional Planning



Slauson Station Area Transit Oriented Communities Specific Plan

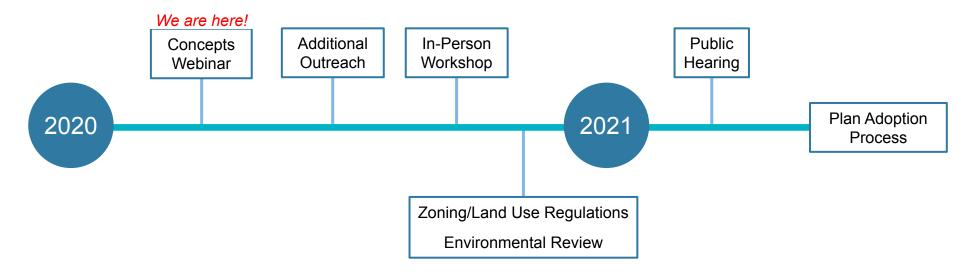
#### New upcoming effort focused on Florence-Firestone community.

Staff Contact: Norman Ornelas Jr., Regional Planner nornelas@planning.lacounty.gov

# Next Steps & Future Outreach

Los Angeles City Planning

## **TNP Next Steps**



66

## Follow-up and Providing Feedback

- TNP Survey
- South LA Climate Commons Interest Form
- Webinar Resources
  - Story Map
  - Summary of What We Heard
  - Webinar Presentation Video



# Slauson Corridor Transit Neighborhood Plan (TNP)





Steven Katigbak steven.katigbak@lacity.org (213) 978-1349 Andrew Pasillas andrew.pasillas@lacity.org (213) 978-1518

Stay informed, Stay engaged, Stay healthy https://planning4la.org/slauson-corridor-tnp

